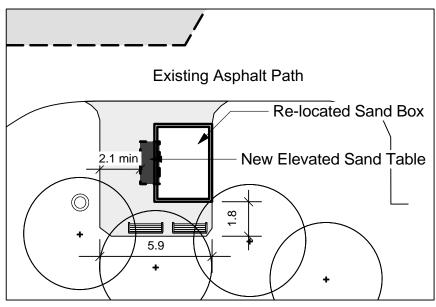


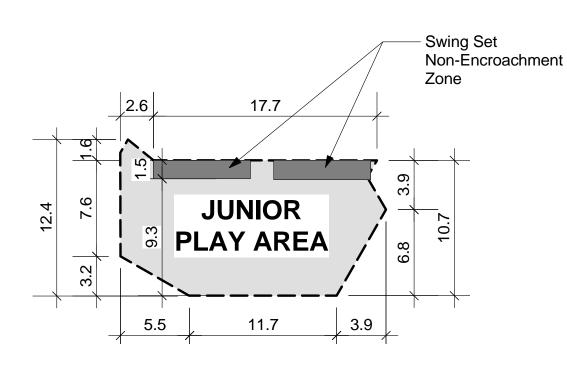
No Play Equipment protective surfacing zone within this area (sloped Wood Fibre to meet safety surfacing grade).

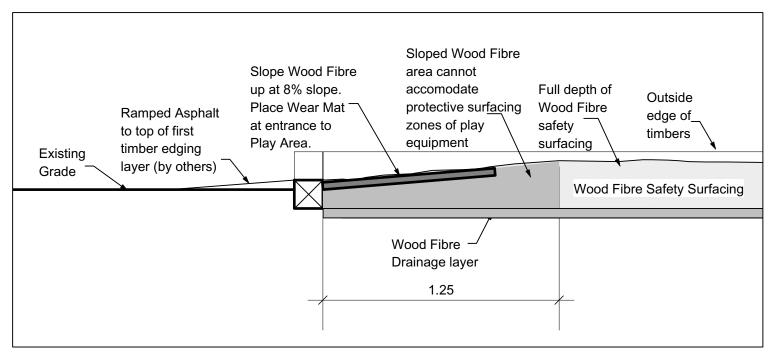
- Accessible Entrance to Play Area (typ.) (see detail below) - Ramped Asphalt into Play Area (typ.)

Swing Set No-Encroachment Zone



Asphalt Path & Sitting Area
1:200





## Accessible Entrance to Play Area Detail

CONTRACTOR TO CONFIRM ALL DIMENSIONS AND REPORT ANY DISCREPANCIES TO CONTRACT ADMINISTRATOR PRIOR TO CONSTRUCTION. LOCATION OF UNDERGROUND STRUCTURES AS SHOWN ARE BASED ON THE BEST INFORMATION AVAILABLE BUT NO GUARANTEE IS GIVEN THAT ALL EXISTING UTILITIES ARE SHOWN OR THAT THE GIVEN LOCATIONS ARE EXACT. CONFIRMATION OF EXISTENCE AND EXACT LOCATION OF ALL SERVICES MUST BE OBTAINED FROM THE INDIVIDUAL UTILITIES BEFORE PROCEEDING WITH CONSTRUCTION.



THE CITY OF WINNIPEG
Planning, Property and Development Department
Planning and Land Use Division
Unit 15 - 30 Fort Street, Winnipeg, MB, (R3C 4X5)

|    | DESIGNED BY                    | SF           | CHECKED BY  |  |      |
|----|--------------------------------|--------------|-------------|--|------|
| t  | DRAWN BY                       | SP           | APPROVED BY | MANAGER,<br>PARK AND OPEN SPACES           | DATE |
| 5) | HORIZ. SCALE VERT. SCALE 1:300 |              |             |  |      |
| ,  | DATE                           | January 2008 |             | MANAGER,<br>PLANNING AND LAND USE DIVISION | DATE |

| DRAWING TITLE | DRAWING NO.      |                             |  |
|---------------|------------------|-----------------------------|--|
| MACHRAY       |                  |                             |  |
| Layout of     | Play Areas       | M.7-H4-R1                   |  |
| SITE ADDRESS  | 475 Anderson Ave | BID OPPORTUNITY NO. 82-2008 |  |