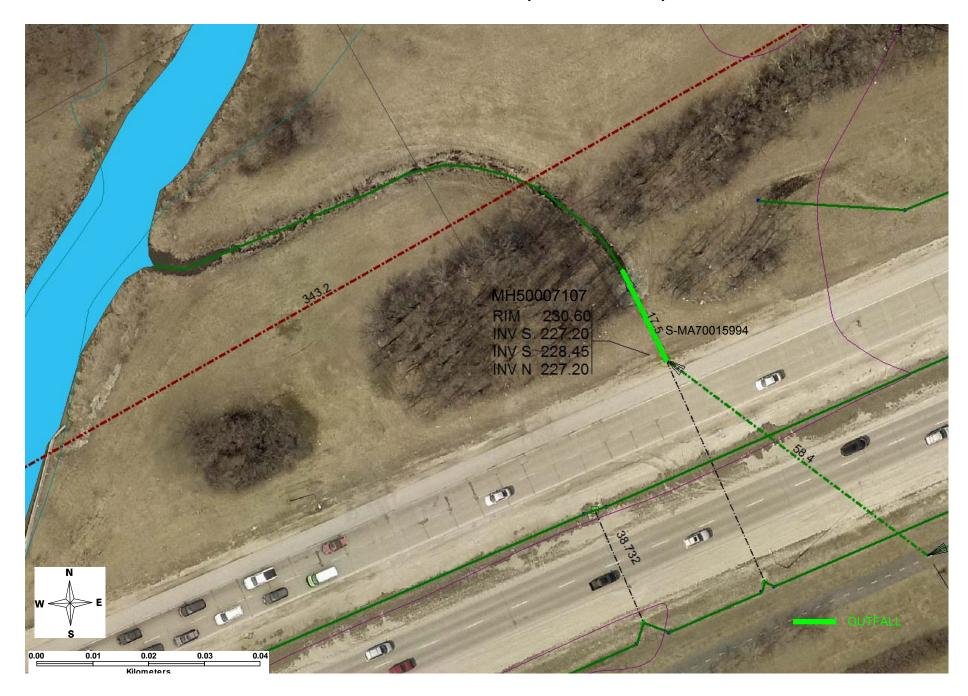
APPENDIX B – OUTFALL GENERAL LOCATION MAPS AND SITE SPECIFIC SUPPORTING DOCUMENTATION

BISHOP GRANDIN OUTFALL - (S-MA70015994)

800 MILLIMETER DIAMETER LAND DRAINAGE SEWER OUTFALL LOCATED EAST OF ST. ANNES ROAD AT SEINE RIVER

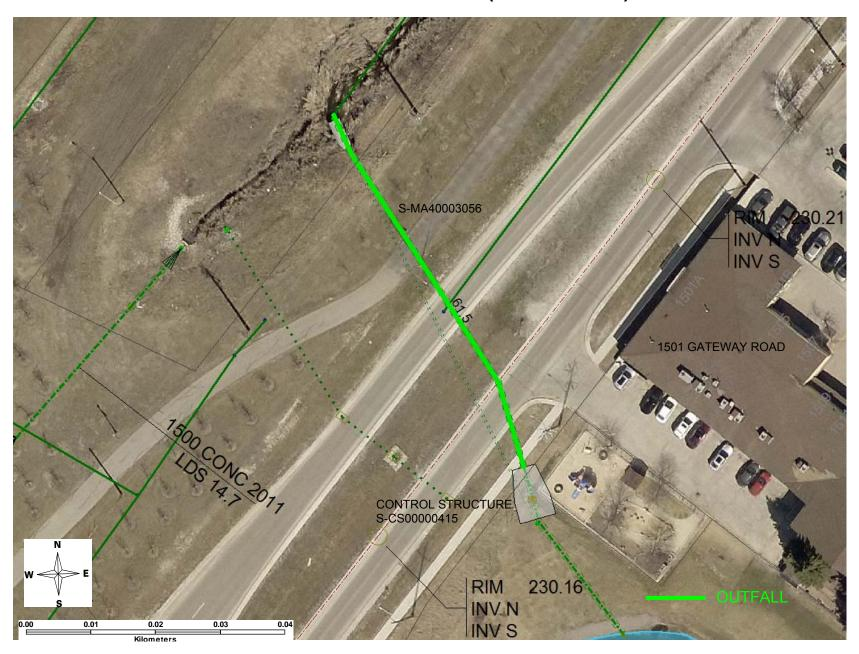
BISHOP GRANDIN OUTFALL - (S-MA70015994)



GATEWAY ROAD OUTFALL - (S-MA40003056)

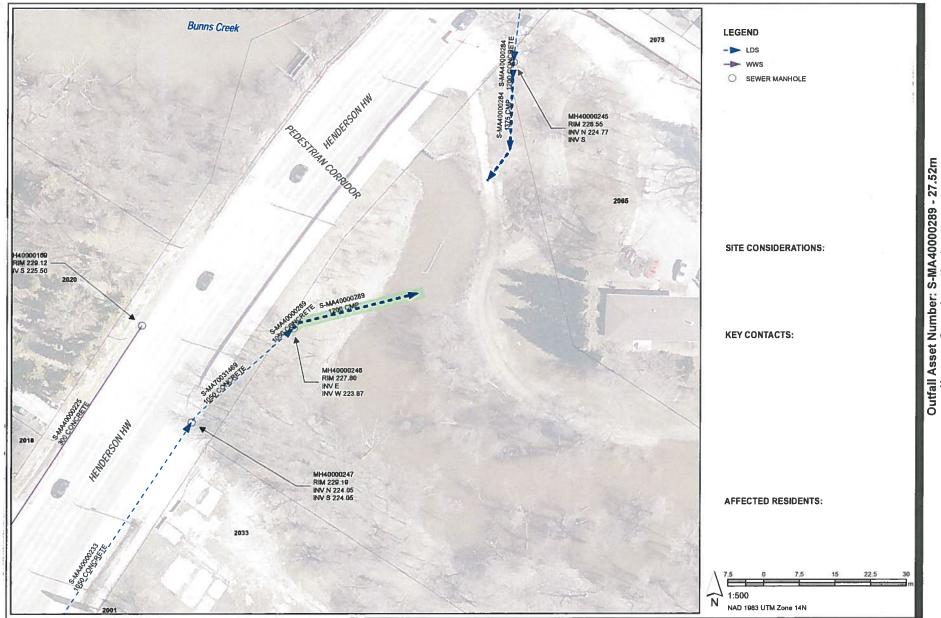
1825 MILLIMETER DIAMETER LAND DRAINAGE SEWER OUTFALL LOCATED ADJACENT TO 1501 GATEWAY ROAD AT BUNNS CREEK

GATEWAY ROAD OUTFALL - (S-MA40003056)



HENDERSON HIGHWAY OUTFALL - (S-MA40000289)

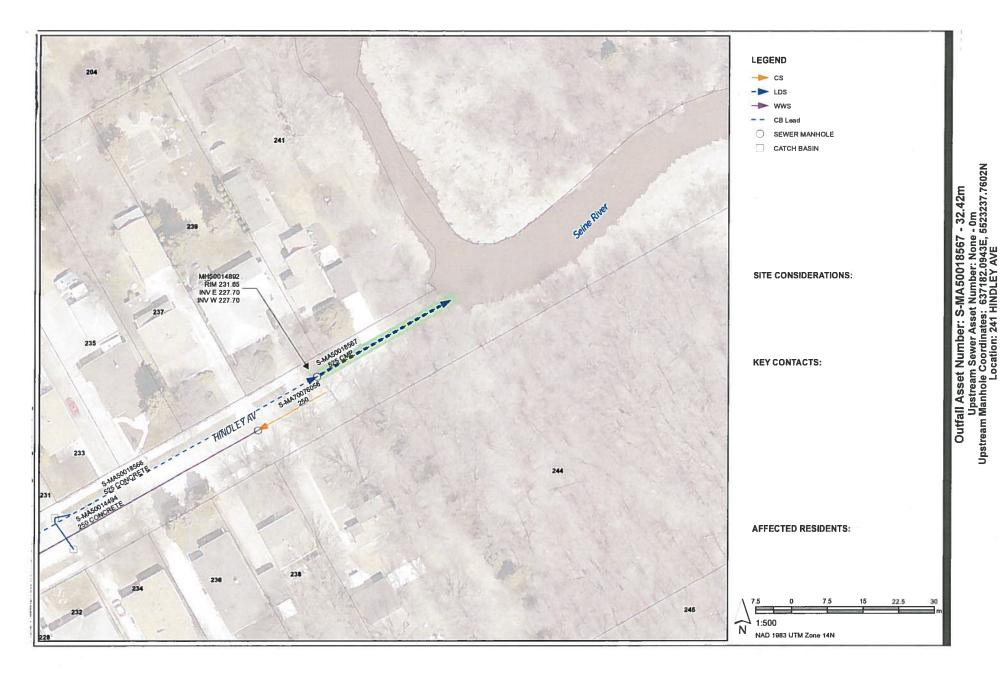
1200 MILLIMETER DIAMETER LAND DRAINAGE SEWER OUTFALL LOCATED ADJACENT TO 2033 HENDERSON HIGHWAY AT BUNNS CREEK



Outfall Asset Number: S-MA40000289 - 27.52m Upstream Sewer Asset Number: None - 0m Upstream Manhole Coordinates: 638412.6167E, 5535794.7272N Location: 2065 HENDERSON HWY

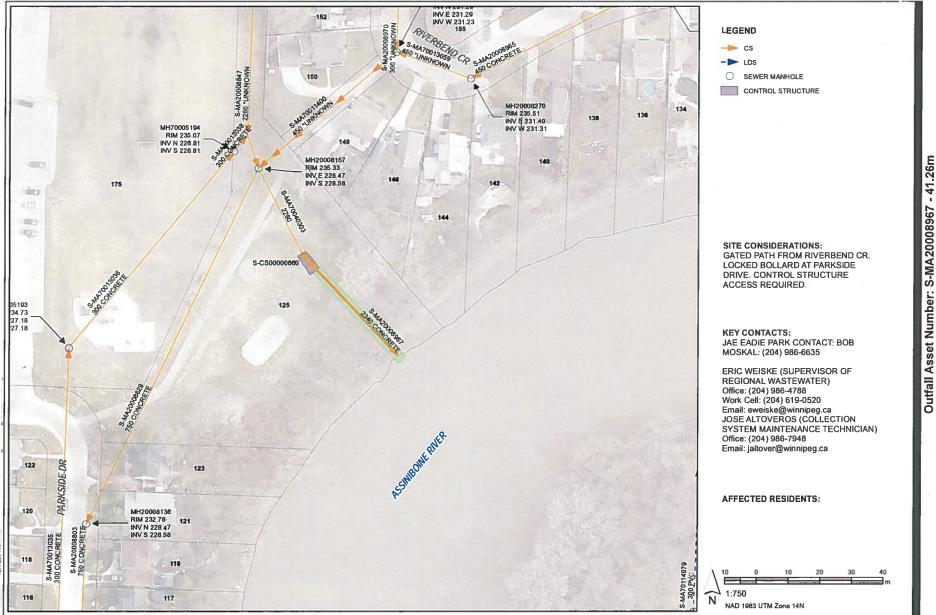
HINDLEY AVENUE OUTFALL - (S-MA50018567)

525 MILLIMETER DIAMETER LAND DRAINAGE SEWER OUTFALL LOCATED AT THE EAST END OF HINDLEY AVENUE AT SEINE RIVER



JAE EADIE PARK OUTFALL - (S-MA20008967)


2340 MILLIMETER DIAMETER COMBINED SEWER OUTFALL LOCATED BEHIND 146 RIVERBEND CRESCENT AT ASSINIBOINE RIVER



Outfall Asset Number: S-MA20008967 - 41.26m Upstream Sewer Asset Number: None - 0m Upstream Manhole Coordinates: 628711.4598E, 5526506.0328N Location: 125 PARKSIDE DR

NORTH DRIVE OUTFALL - (S-MA60013422)

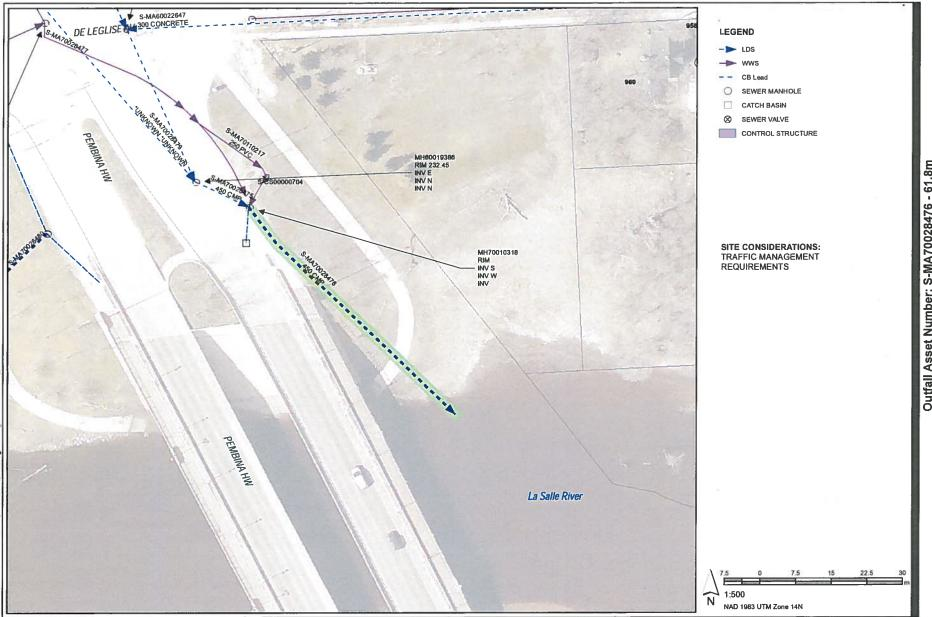
1200 MILLIMETER DIAMETER LAND DRAINAGE SEWER OUTFALL LOCATED NORTH OF WILDWOOD PARK B AT RED RIVER





PEMBINA HIGHWAY OUTFALL - (S-MA70028476)

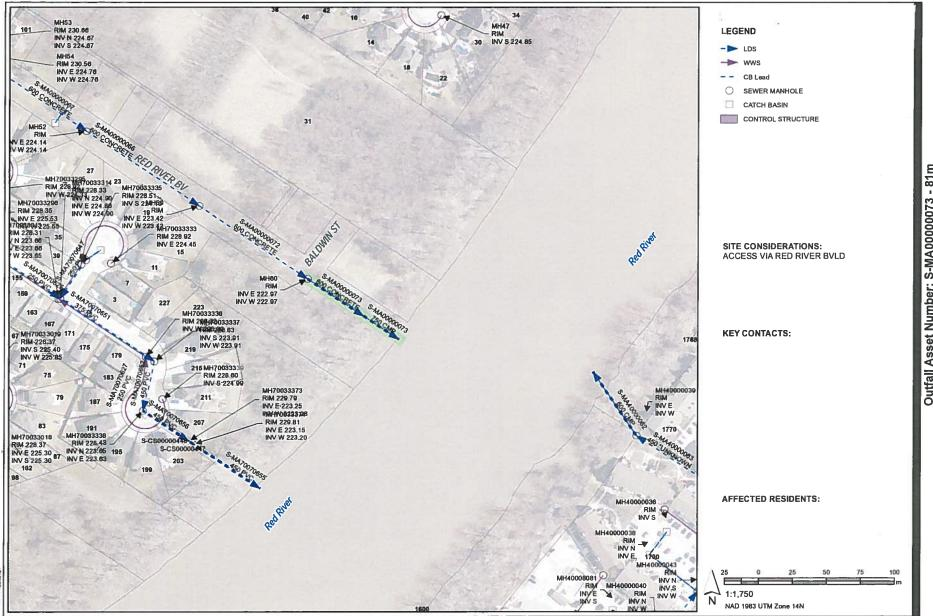
450 MILLIMETER DIAMETER LAND DRAINAGE SEWER OUTFALL LOCATED SOUTH OF DE L'EGLISE AVENUE AT LA SALLE RIVER



Outfall Asset Number: S-MA70028476 - 61.8m Upstream Sewer Asset Number: None - 0m Upstream Manhole Coordinates: 633045.4465E, 5514061.8585N Location: 3564 PEMBINA HWY

RED RIVER BOULEVARD OUTFALL - (S-MA00000073)

750 MILLIMETER DIAMETER LAND DRAINAGE SEWER OUTFALL LOCATED AT THE EAST END OF RED RIVER BOULEVARD AT RED RIVER

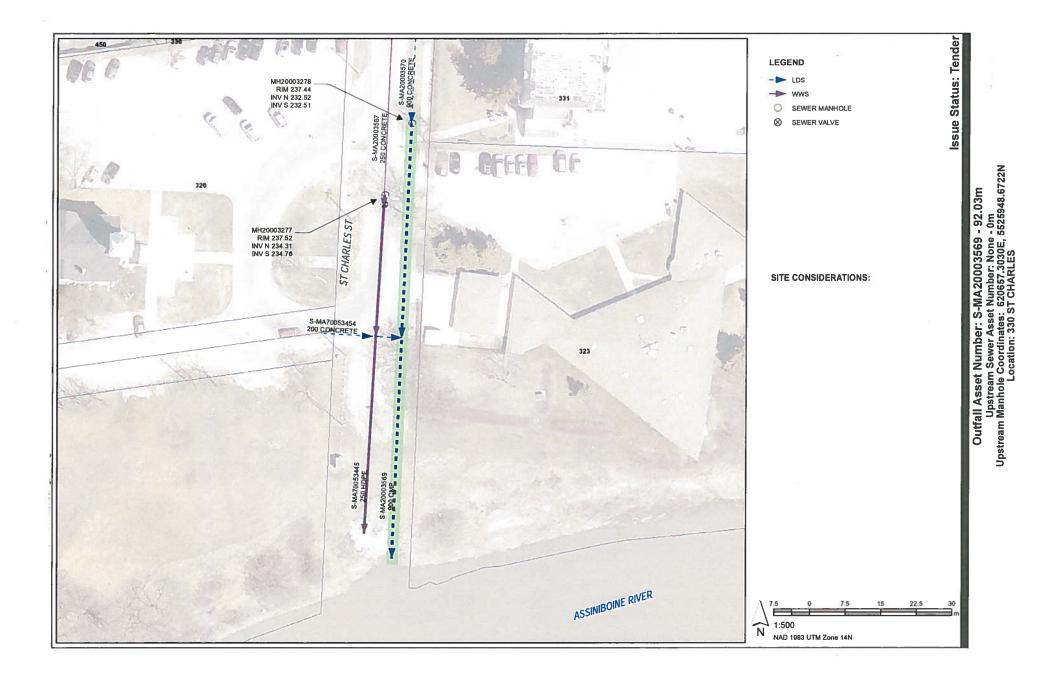


Outfall Asset Number: S-MA00000073 - 81m Upstream Sewer Asset Number: None - 0m Upstream Manhole Coordinates: 637529.7948E, 5535310.7804N Location: 219 MCBETH GROVE



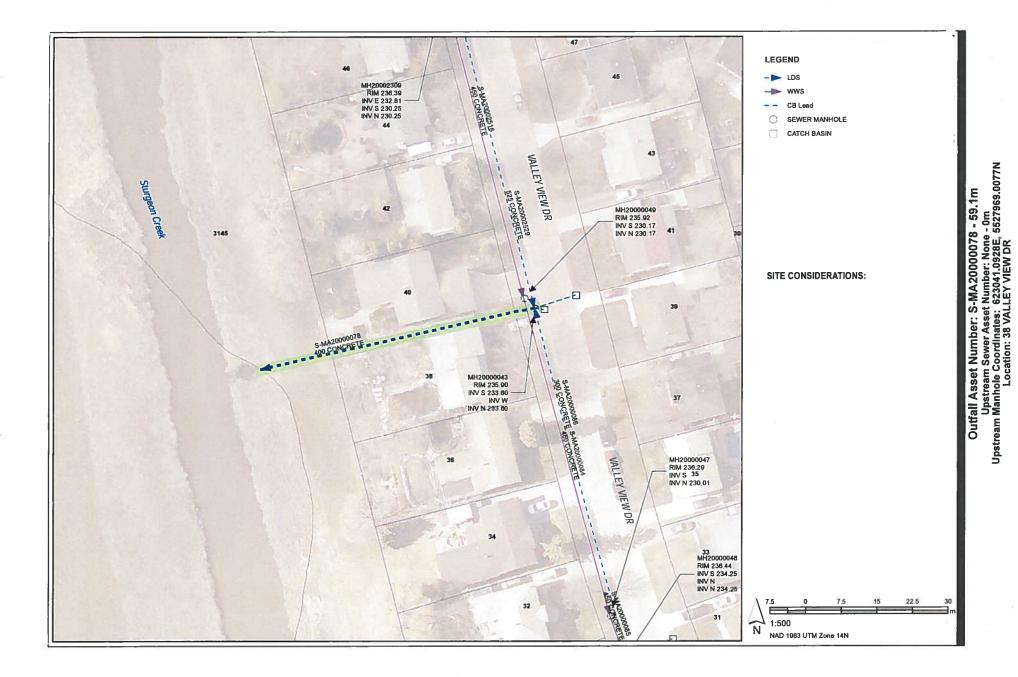
ST. CHARLES STREET OUTFALL - (S-MA20003569)

900 MILLIMETER DIAMETER LAND DRAINAGE SEWER OUTFALL LOCATED AT THE SOUTH END OF ST. CHARLES STREET AT ASSINIBOINE RIVER



VALLEY VIEW DRIVE OUTFALL - (S-MA20000078)

400 MILLIMETER DIAMETER LAND DRAINAGE SEWER OUTFALL LOCATED BETWEEN 40 AND 38 VALLEY VIEW DRIVE AT STURGEON CREEK (ABANDONMENT)



VALLEY VIEW DRIVE NEW OUTFALL

REROUTE THE LAND DRAINAGE SEWER ON VALLEY VIEW DRIVE AND CONSTRUCT A NEW OUTFALL LOCATED BETWEEN 46 AND 48 VALLEY VIEW DRIVE AT STURGEON CREEK

PROPOSED CONSTRUCTION DRAWING OF THE CURRENT LAND DRAINAGE SYSTEM ON VALLEY VIEW DRIVE

