The City of Winnipeg Appendix "B"

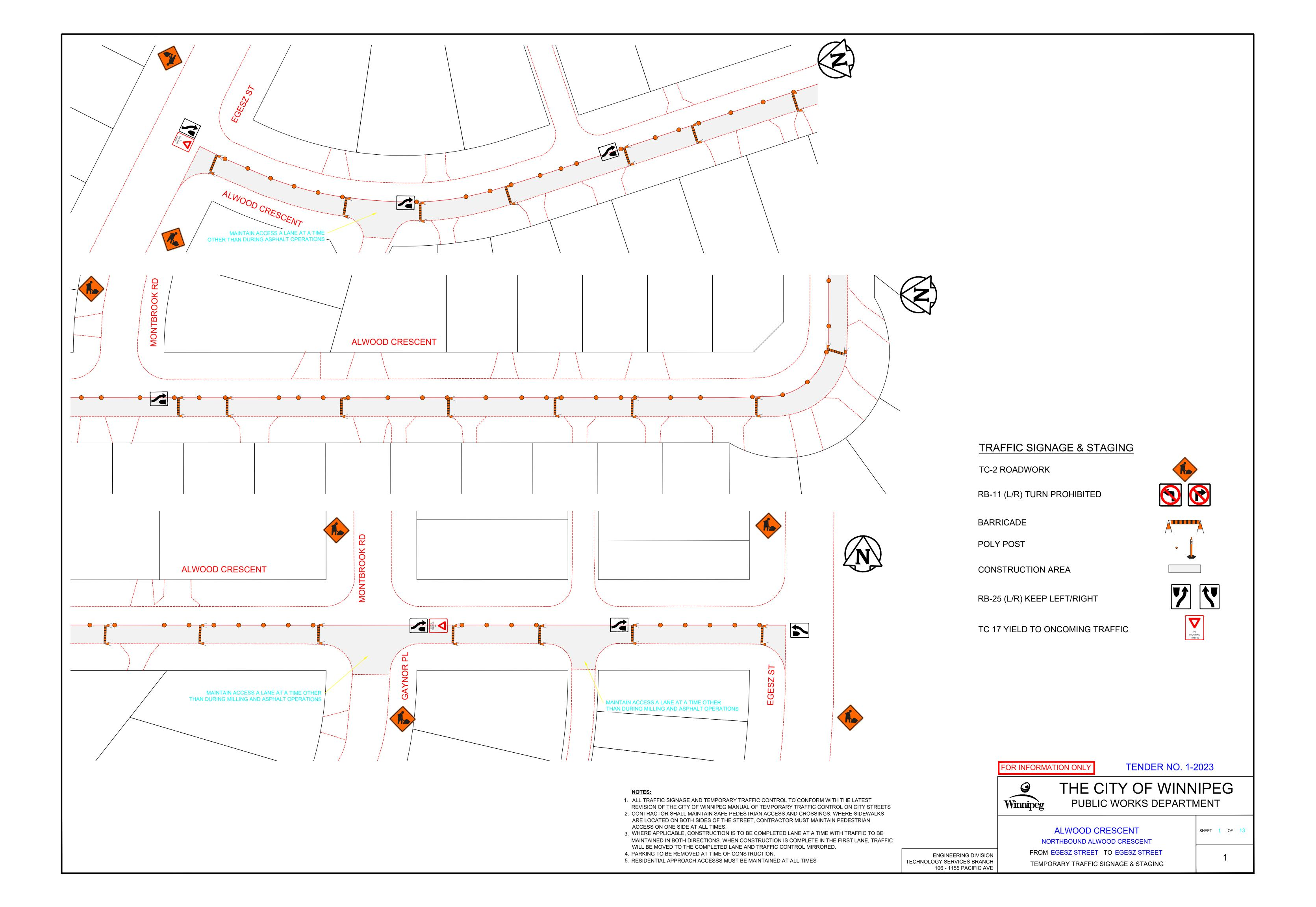
Tender No. 1-2023 ADDENDUM 1

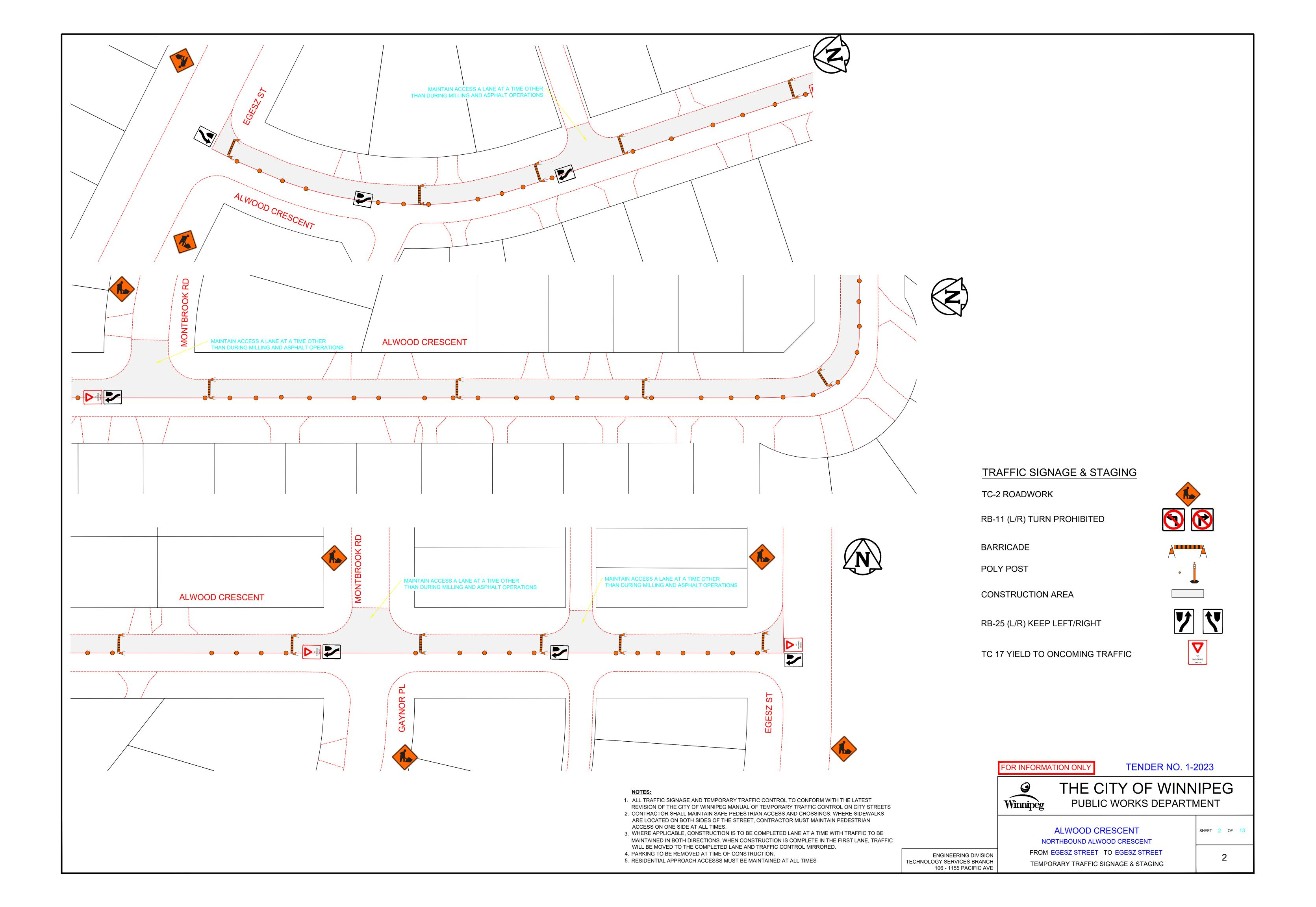
Template Version: eC2022 12 31 - Const Road Works

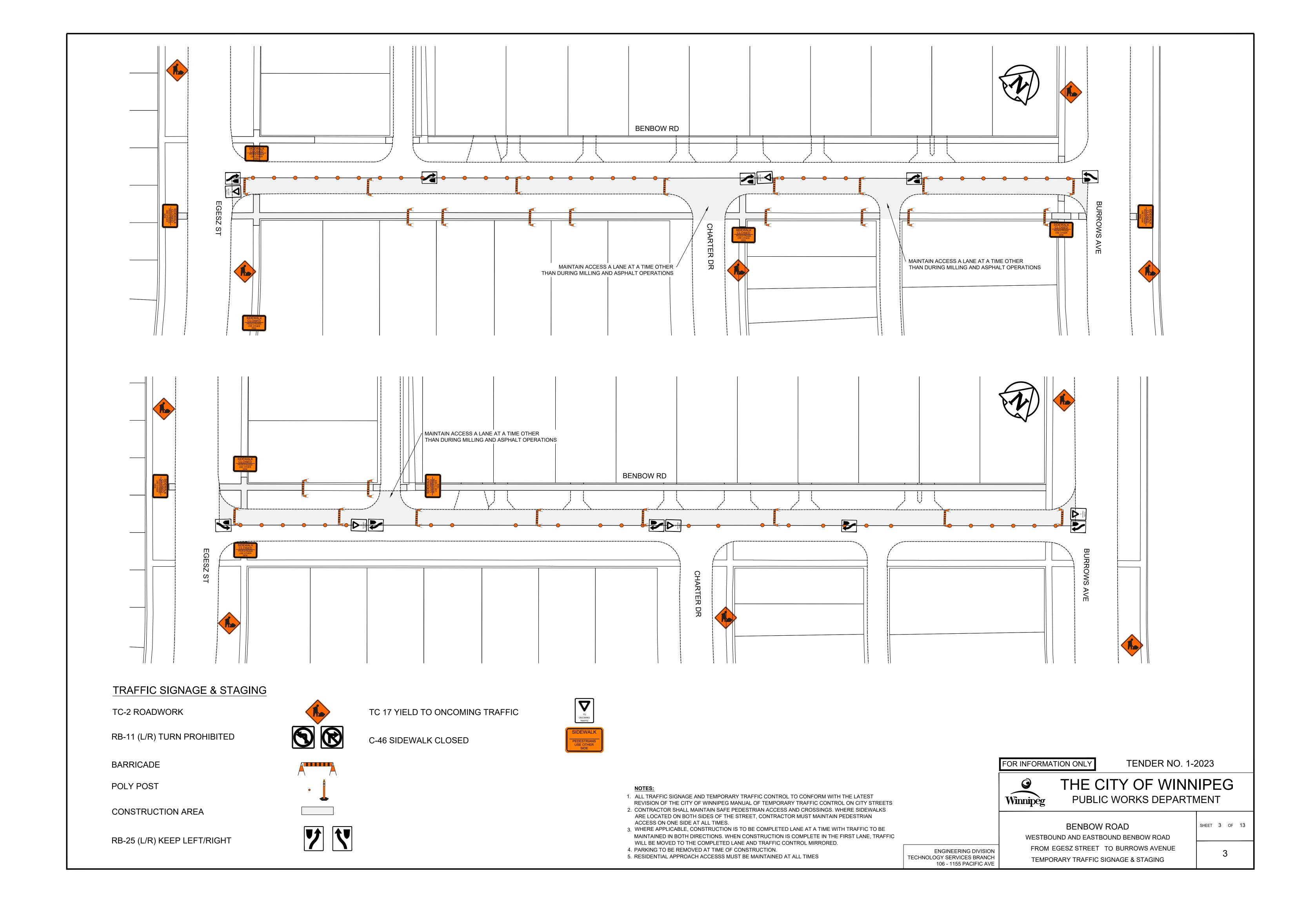
APPENDIX 'B' - TEMPORARY TRAFFIC CONTROL SIGNAGE DRAWINGS

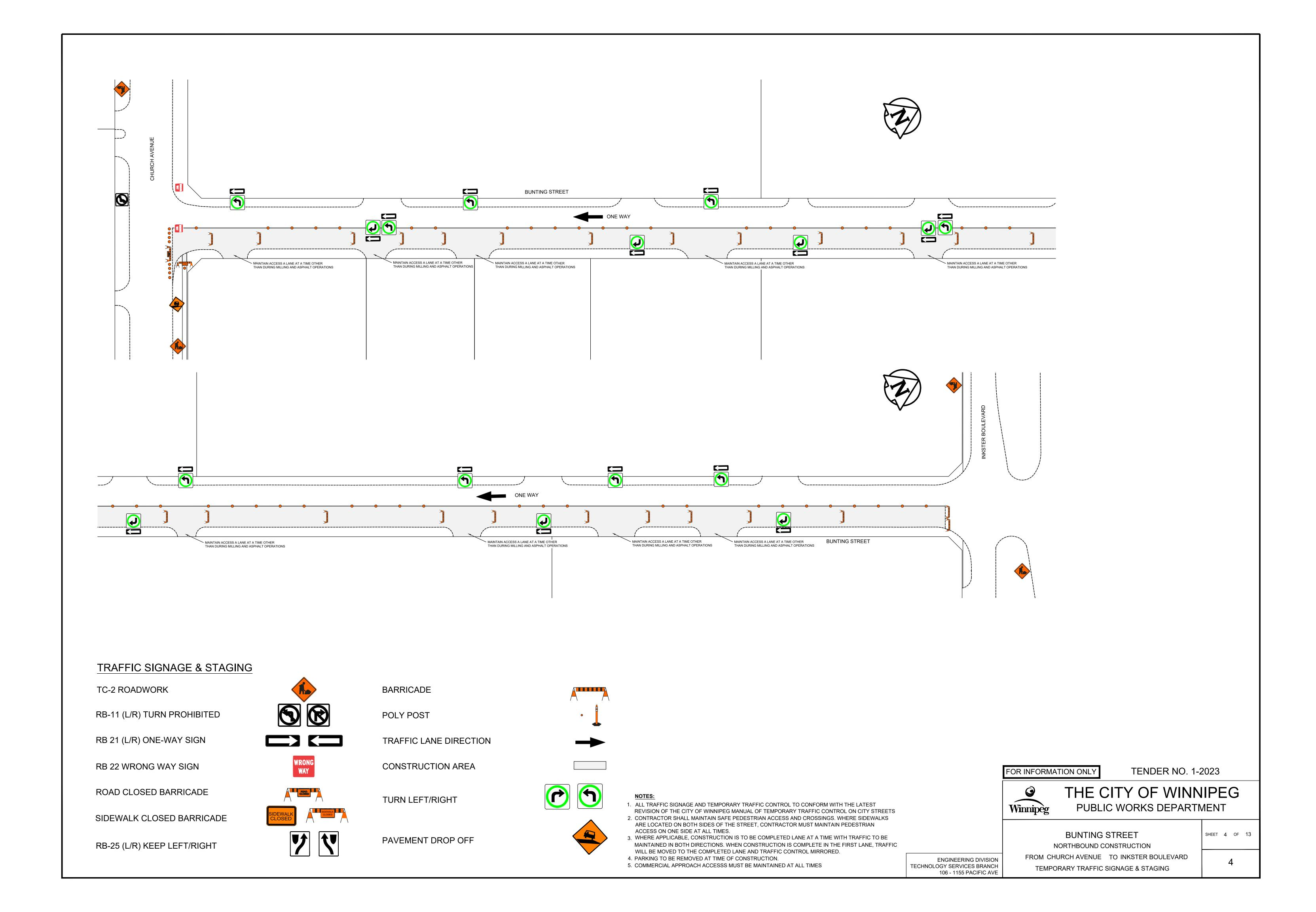
TEMPORARY TRAFFIC CONTROL SIGNAGE DRAWINGS FOR:

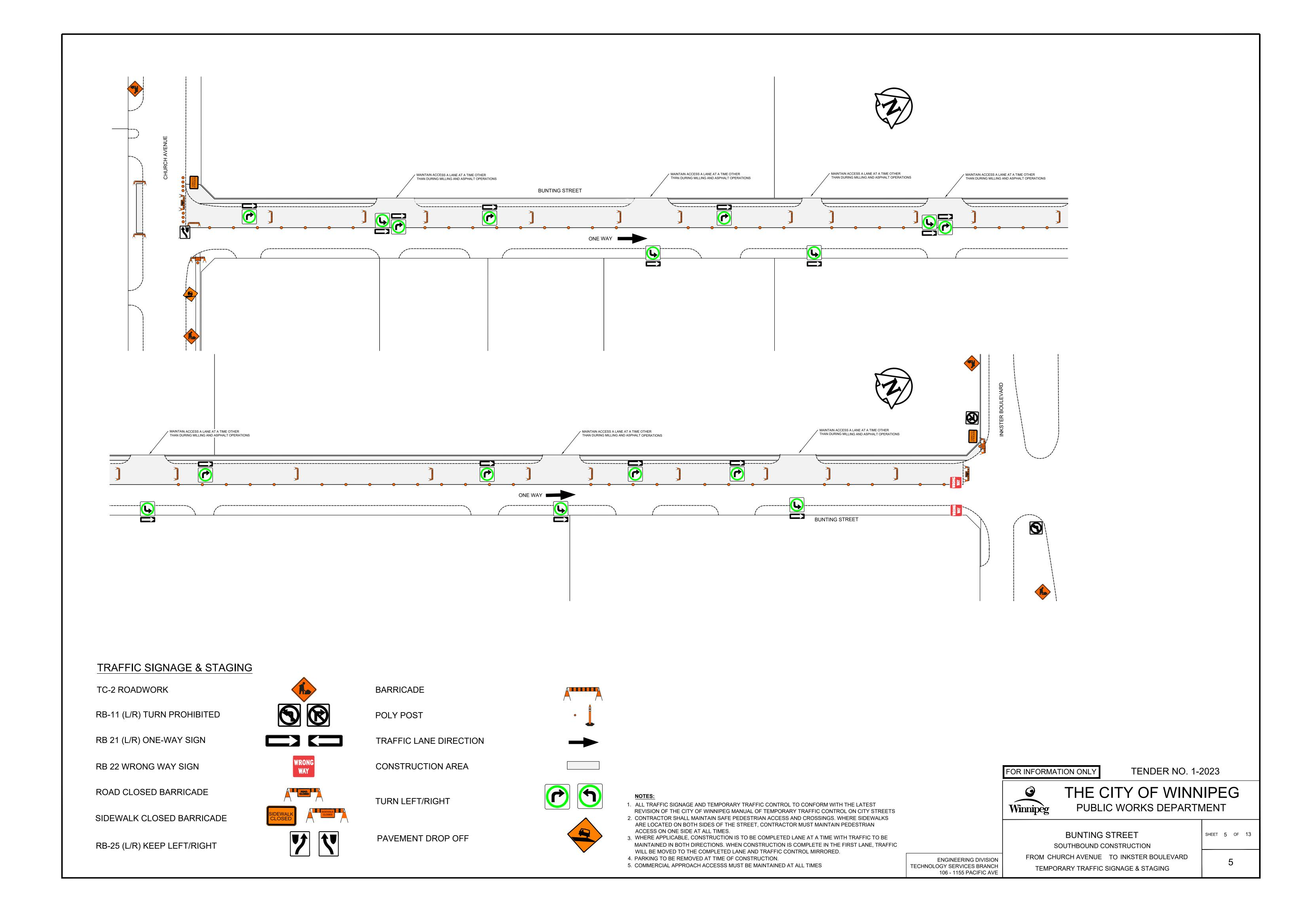
Alwood Crescent from Egesz Street to Egesz Street – Asphalt Pavement Rehabilitation Benbow Road from Egesz Street to Burrows Avenue – Asphalt Pavement Resurfacing Bunting Street from Church Avenue to Inkster Boulevard – Concrete Pavement Rehabilitation Channing Street from Burrows Avenue to Wendon Bay – Asphalt Pavement Resurfacing Charter Drive from Egesz Street to Benbow Road – Asphalt Pavement Resurfacing Garden Grove Drive from Groverdale Avenue to Fairgrove Bay – Asphalt Pavement Rehabilitation Groverdale Avenue from Garden Grove Drive to Burdick Place – Asphalt Pavement Resurfacing Park Lane Avenue from Approximately 367m South of Selkirk Avenue to Selkirk Avenue – Construction of New Concrete Sidewalk

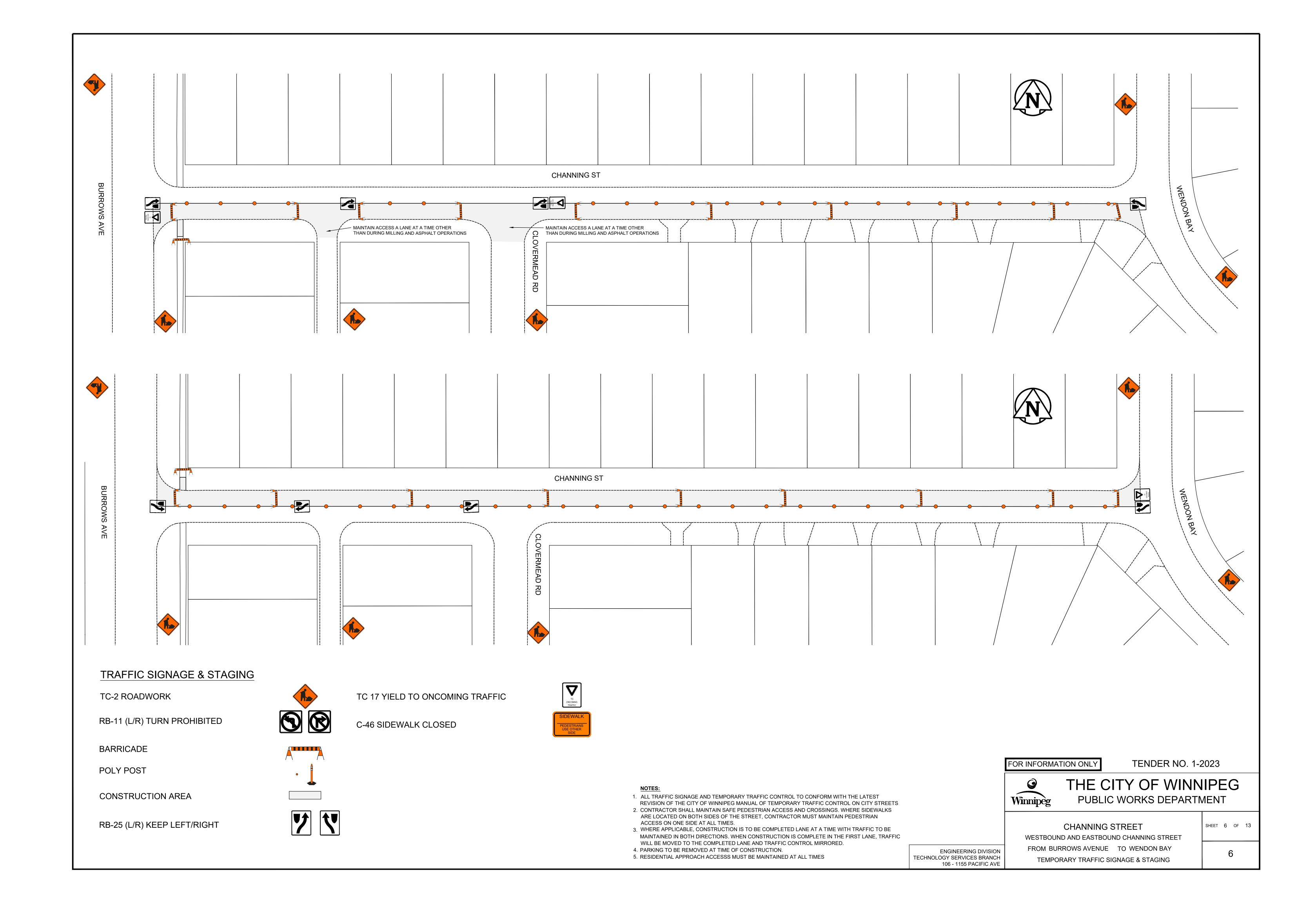


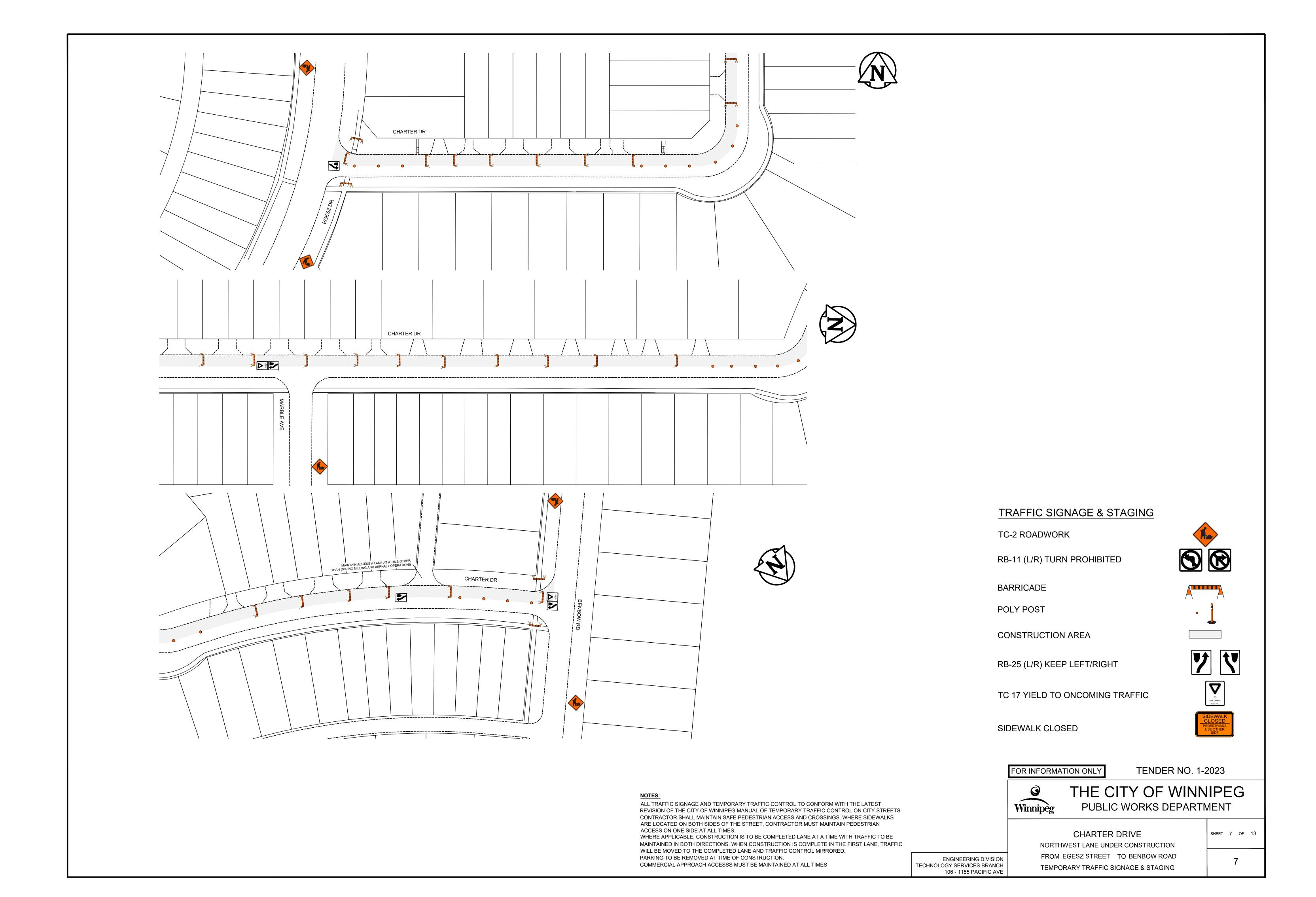


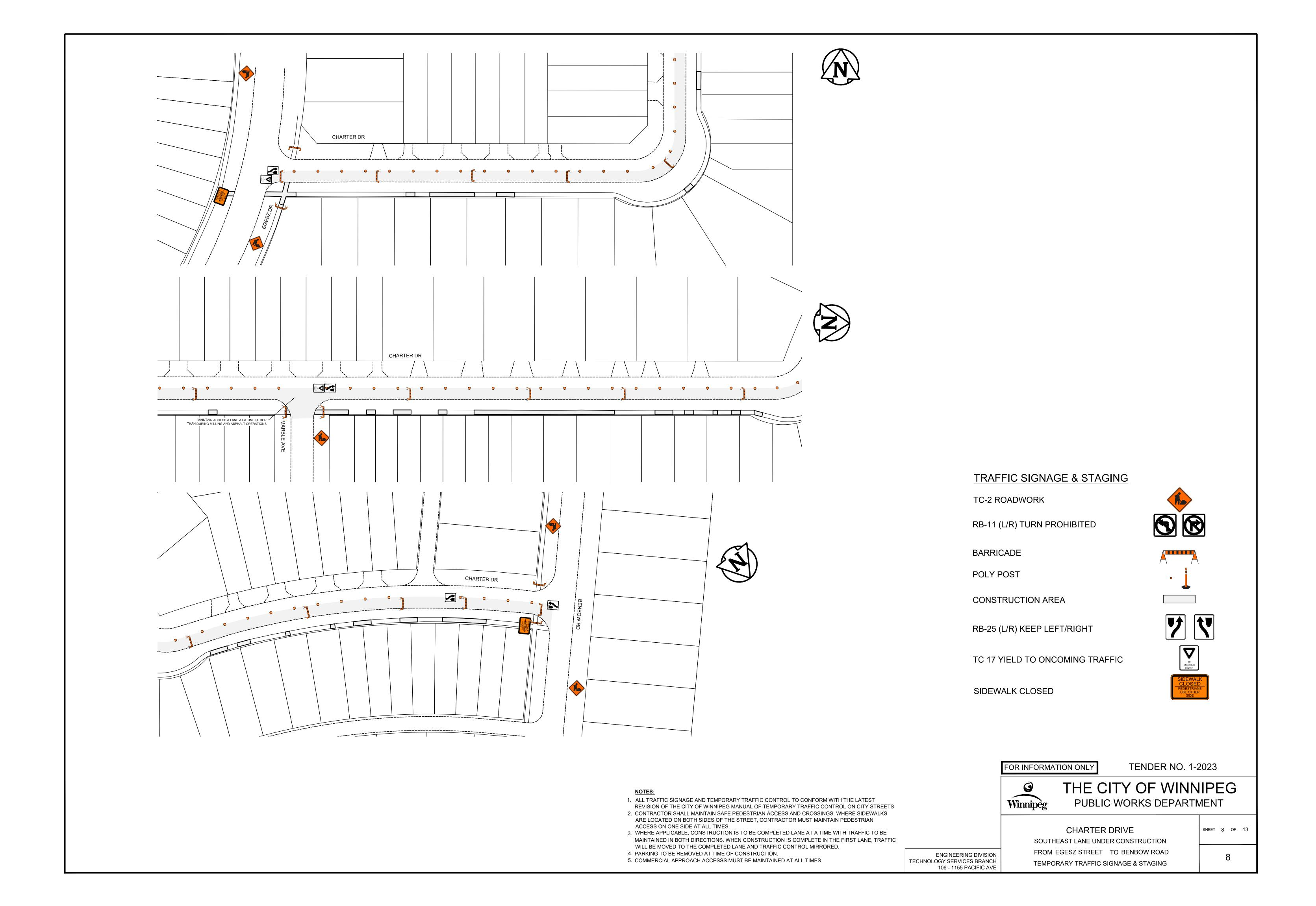


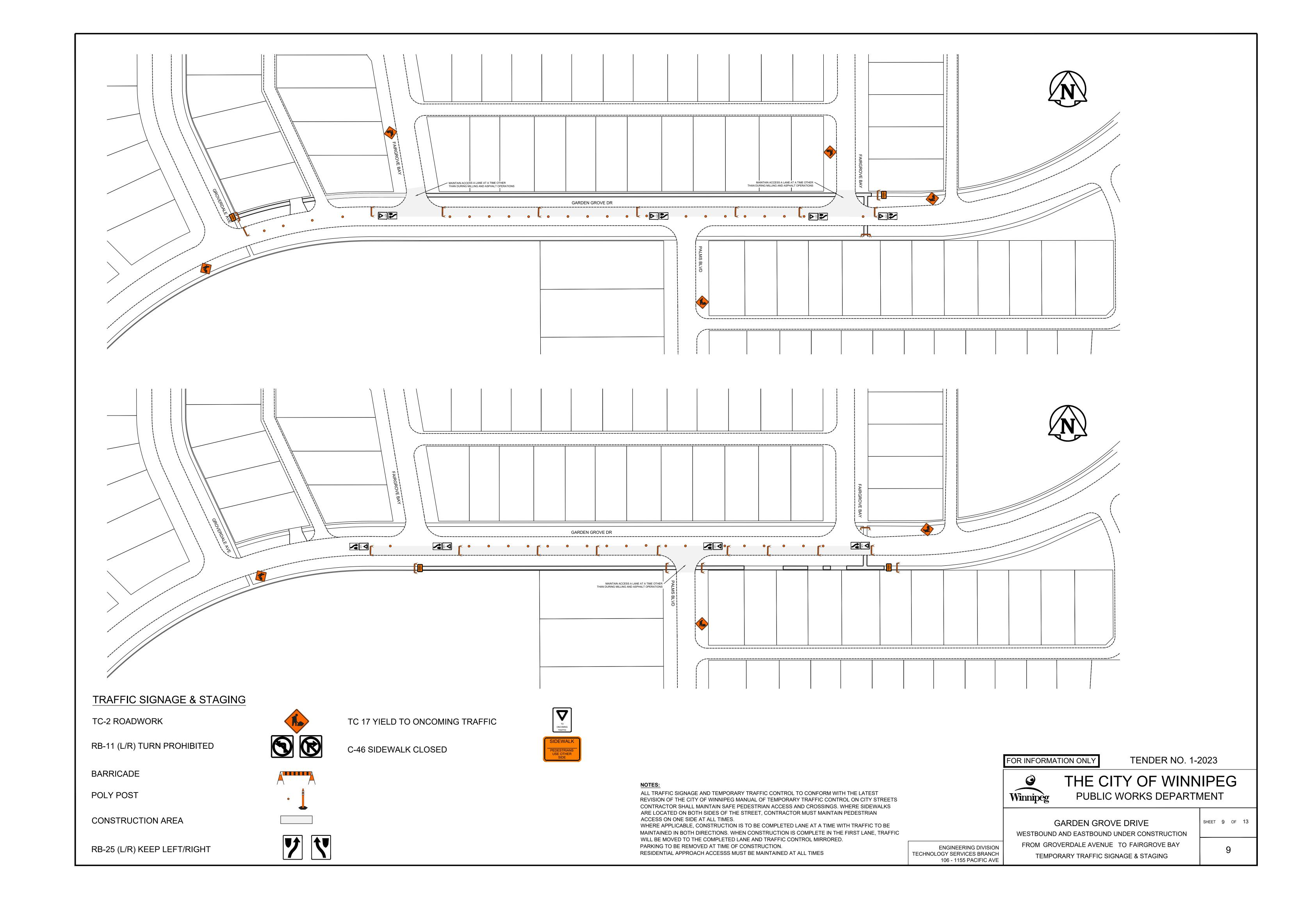


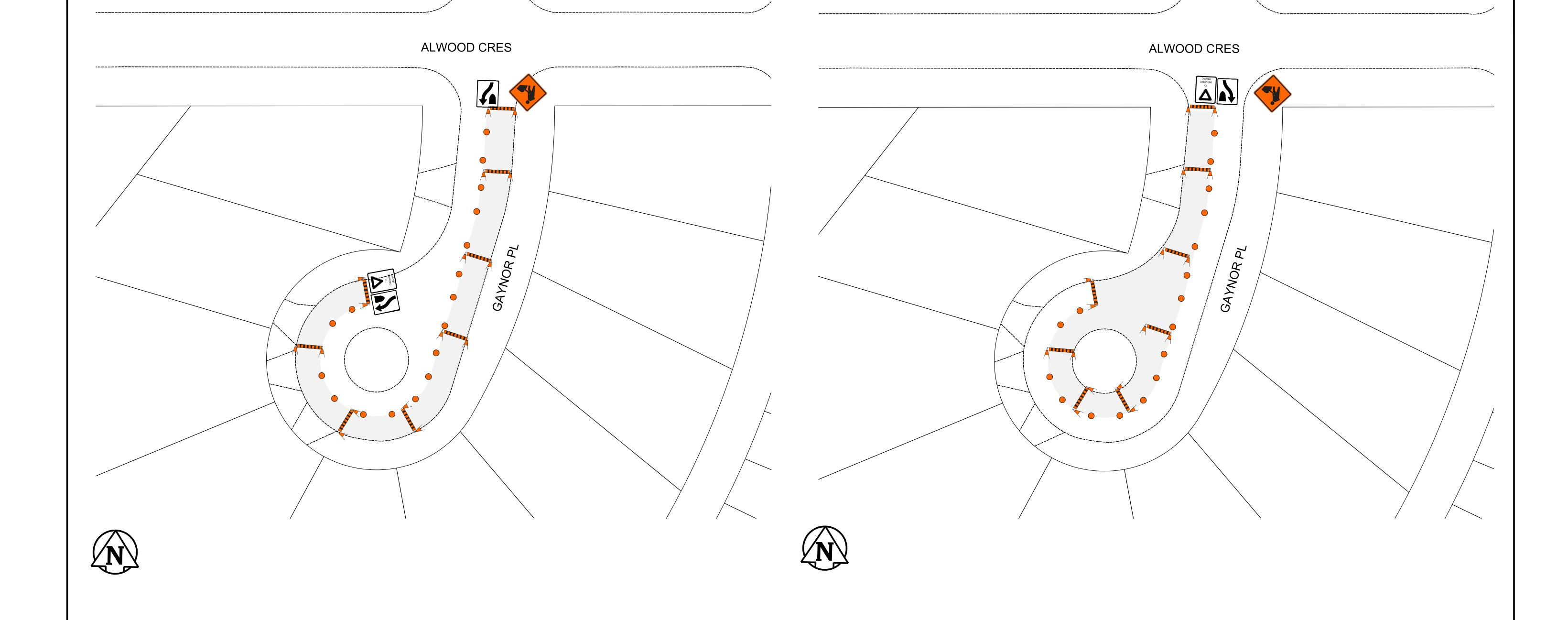












TRAFFIC SIGNAGE & STAGING

TC-2 ROADWORK

RB-11 (L/R) TURN PROHIBITED

BARRICADE

POLY POST

CONSTRUCTION AREA

RB-25 (L/R) KEEP LEFT/RIGHT



TC 17 YIELD TO ONCOMING TRAFFIC









1. ALL TRAFFIC SIGNAGE AND TEMPORARY TRAFFIC CONTROL TO CONFORM WITH THE LATEST REVISION OF THE CITY OF WINNIPEG MANUAL OF TEMPORARY TRAFFIC CONTROL ON CITY STREETS 2. CONTRACTOR SHALL MAINTAIN SAFE PEDESTRIAN ACCESS AND CROSSINGS. WHERE SIDEWALKS

ARE LOCATED ON BOTH SIDES OF THE STREET, CONTRACTOR MUST MAINTAIN PEDESTRIAN ACCESS ON ONE SIDE AT ALL TIMES. 3. WHERE APPLICABLE, CONSTRUCTION IS TO BE COMPLETED LANE AT A TIME WITH TRAFFIC TO BE

MAINTAINED IN BOTH DIRECTIONS. WHEN CONSTRUCTION IS COMPLETE IN THE FIRST LANE, TRAFFIC WILL BE MOVED TO THE COMPLETED LANE AND TRAFFIC CONTROL MIRRORED. 4. PARKING TO BE REMOVED AT TIME OF CONSTRUCTION.

5. RESIDENTIAL APPROACH ACCESSS MUST BE MAINTAINED AT ALL TIMES

FOR INFORMATION ONLY

TENDER NO. 1-2023



THE CITY OF WINNIPEG PUBLIC WORKS DEPARTMENT

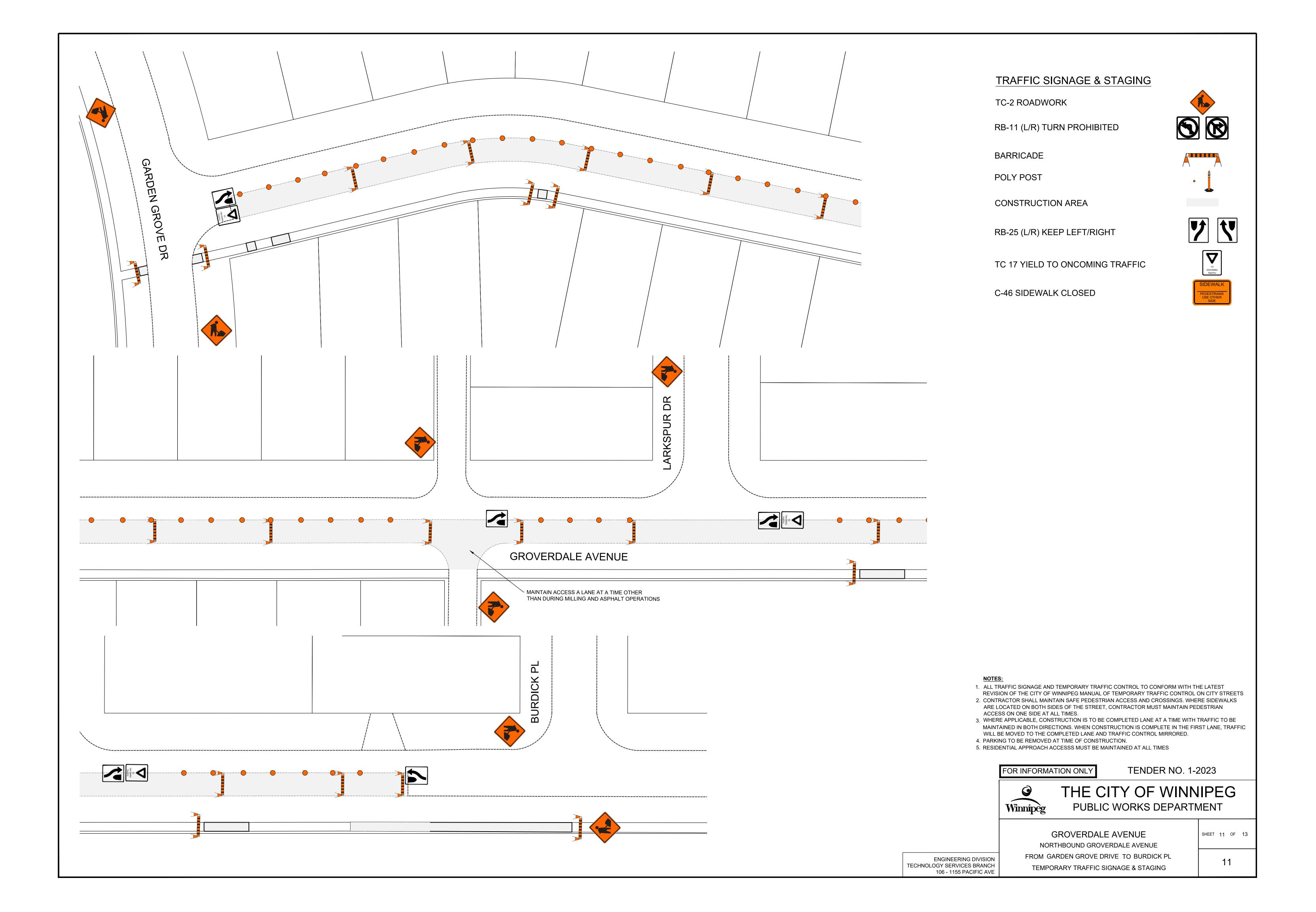
GAYNOR PLACE NORTHBOUND AND SOUTHBOUND GAYNOR PLACE FROM ALWOOD CRES TO END

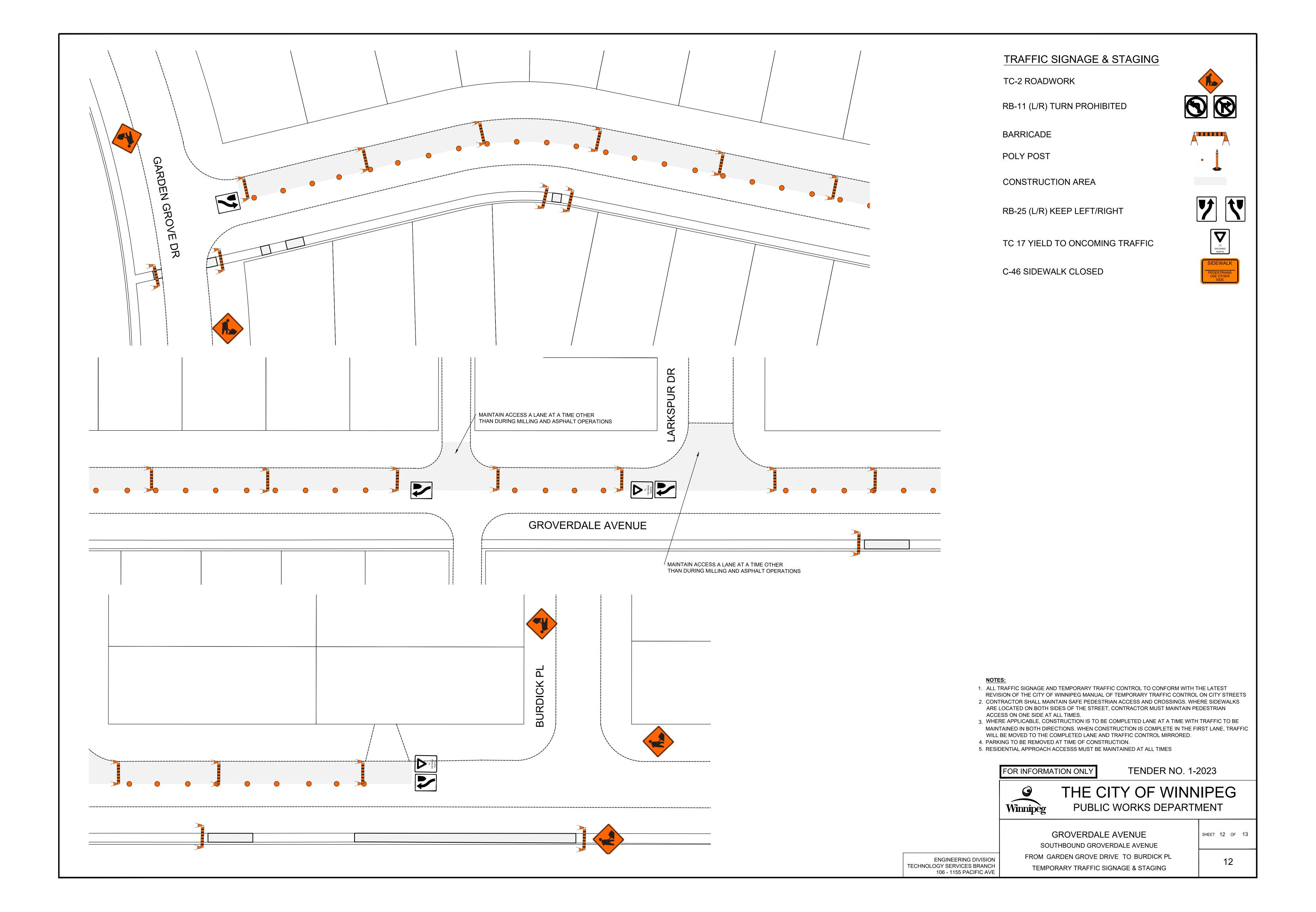
10

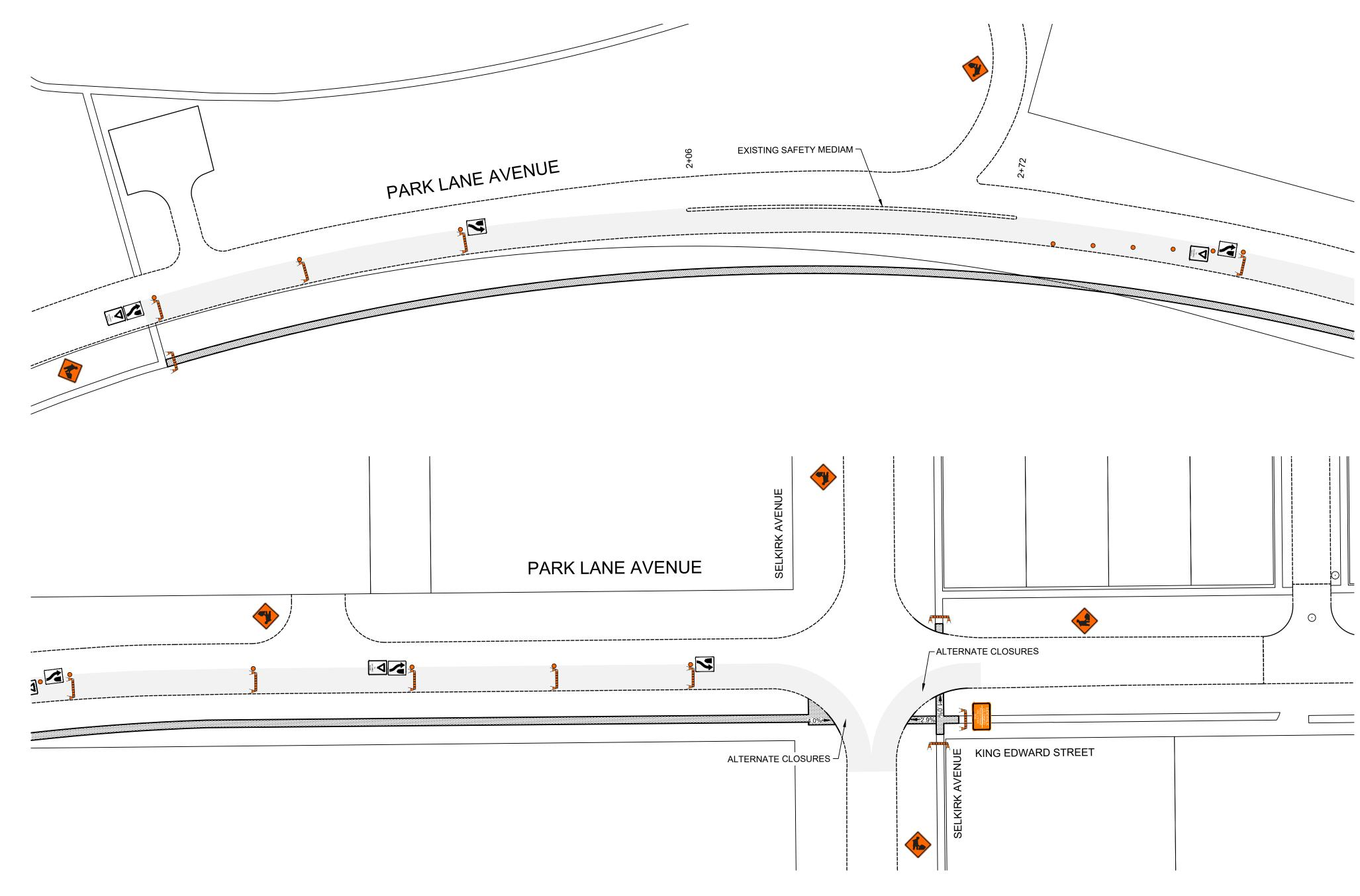
SHEET 10 OF 13

ENGINEERING DIVISION TECHNOLOGY SERVICES BRANCH 106 - 1155 PACIFIC AVE

TEMPORARY TRAFFIC SIGNAGE & STAGING







TRAFFIC SIGNAGE & STAGING

TC-2 ROADWORK

RB-11 (L/R) TURN PROHIBITED

BARRICADE

POLY POST

CONSTRUCTION AREA

RB-25 (L/R) KEEP LEFT/RIGHT

TC 17 YIELD TO ONCOMING TRAFFIC

C-46 SIDEWALK CLOSED











1. ALL TRAFFIC SIGNAGE AND TEMPORARY TRAFFIC CONTROL TO CONFORM WITH THE LATEST REVISION OF THE CITY OF WINNIPEG MANUAL OF TEMPORARY TRAFFIC CONTROL ON CITY STREETS 2. CONTRACTOR SHALL MAINTAIN SAFE PEDESTRIAN ACCESS AND CROSSINGS. WHERE SIDEWALKS

ARE LOCATED ON BOTH SIDES OF THE STREET, CONTRACTOR MUST MAINTAIN PEDESTRIAN ACCESS ON ONE SIDE AT ALL TIMES. 3. WHERE APPLICABLE, CONSTRUCTION IS TO BE COMPLETED LANE AT A TIME WITH TRAFFIC TO BE

MAINTAINED IN BOTH DIRECTIONS. WHEN CONSTRUCTION IS COMPLETE IN THE FIRST LANE, TRAFFIC

WILL BE MOVED TO THE COMPLETED LANE AND TRAFFIC CONTROL MIRRORED. 4. PARKING TO BE REMOVED AT TIME OF CONSTRUCTION. 5. RESIDENTIAL APPROACH ACCESSS MUST BE MAINTAINED AT ALL TIMES

FOR INFORMATION ONLY

TENDER NO. 1-2023



THE CITY OF WINNIPEG PUBLIC WORKS DEPARTMENT

PARK LANE AVENUE SHEET 13 OF 13 NORTHBOUND PARK LANE AVENUE FROM PARK LANE EXISTING SIDEWALK TO SELKIRK AVENUE 13 TEMPORARY TRAFFIC SIGNAGE & STAGING

ENGINEERING DIVISION TECHNOLOGY SERVICES BRANCH 106 - 1155 PACIFIC AVE