APPENDIX 'A' GEOTECHNICAL REPORT

APPENDIX 'A' - GEOTECHNICAL REPORT

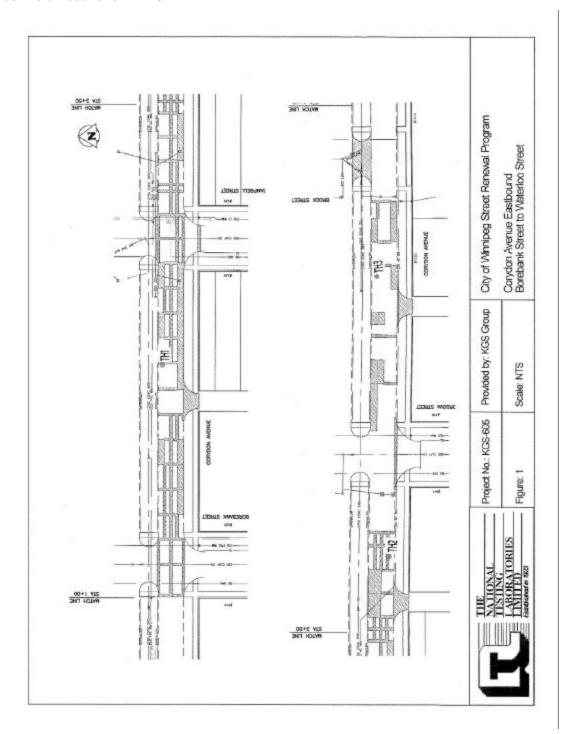
TABLE OF CONTENTS

GEOTECHNICAL REPORT FOR CORYDON AVENUE EASTBOUND	1
Test Hole Locations #1 - #3	1
Test Hole Locations #4 - #10	2
Summary of Core Samples	3
Test Hole #1 Log for Corydon Avenue	4
Test Hole #2 Log for Corydon Avenue	5
Test Hole #3 Log for Corydon Avenue	6
Test Hole #4 Log for Corydon Avenue	7
Test Hole #5 Log for Corydon Avenue	8
Test Hole #6 Log for Corydon Avenue	9
Test Hole #7 Log for Corydon Avenue	10
Test Hole #8 Log for Corydon Avenue	11
Test Hole #9 Log for Corydon Avenue	12
Test Hole #10 Log for Corydon Avenue	13
Pavement Core Photos 1-8	14
Pavement Core Photos 9-10	15

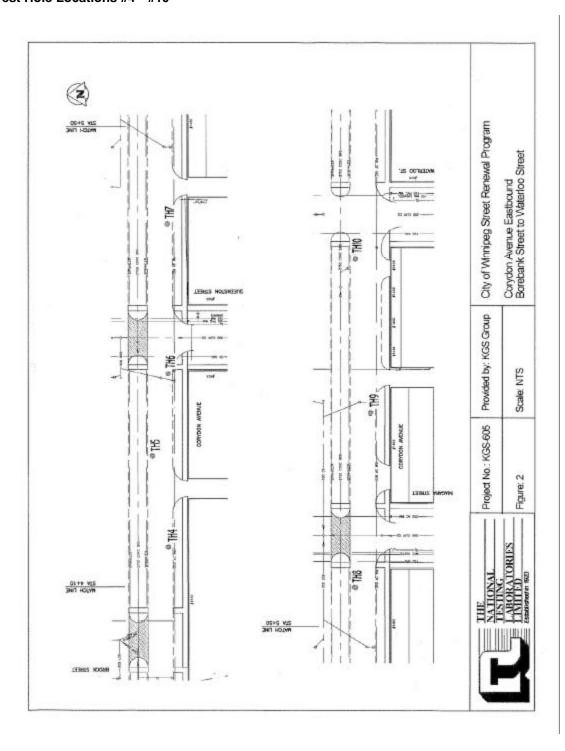
The geotechnical report is provided to aid in the Contractor's evaluation of the existing pavement structure and/or soil conditions. The information presented is considered accurate at the locations shown on the Drawings and at the time of drilling. However, variations in pavement structure and/or soil conditions may exist between test holes and fluctuations in groundwater levels can be expected seasonally and may occur as a result of construction activities. The nature and extent of variations may not become evident until construction commences.

Geotechnical Report for Corydon Avenue Eastbound

Test Hole Locations #1 - #3



Test Hole Locations #4 - #10




Summary of Core Samples

Otty of Winnipeg
2016 City of Winnipeg Street Renewal
Geotebrica: Investigation
Coryclon Avenue Eastbound
Coryclon Avenue Eastbound
Bonsbank Street to Winterloo Street


		Pavement Surface	aface	Payerient Sh	ucture Material		Sample	Montre		Particle St	Particle Size Analysis		N	Attentional Limits	its
hole	Testhole		Thickness		Thickness	Sample	Depth	Content	Gravel	Sand	Sik	Clay.	Liquid	Placen	Plasticity
0	Location	Type	(mm)	Type	(ww)	Description	(m)	1367	(30)	(38)	(%)	(30)	Limit	LINK	Limit
L	Corydon Ave., Median Lane	AsphiliConcrete	62/200	NA	NA									2000000	
	Conydon Ave., Curb Lane	Asphal/Concrete	51/165	NW	NA										
-	Corydon Ave., Median Lane	Asphal/Concrete-	001100	N/A	NA										
	Darydon Ave., Curb Lane	Concrete	316	NA	NN	Clayey Sit.	6.0	32.6	0.0	9.2	50.0	312	32	12	- 47
10	Corydon Ave., Median Lane	Apphill/Concrete	59250	NX	NN		9.0	22.4	9%	9.2	68.3	23.8	26	16	10
	Conydon Ave., Out-Lane	Asphal/Concrete	83/202	N.Y.	NA	Clayery Sit	0.3	24.3	3.4	11.4	61.6	23.6	27	15	12
	Condon Ave., Curb Lane	Concrete	230	20.8	NA		1								2000
_	Conydon Ave., Median Lane	Asphalt/Concrete	84/240	NYA	NIA	CBy	1.8	35.2	0.0	1.4	9'6	89.0	88	25	63
-	Conydon Ave., Outb Lane	Asphalt/Contracte	59/220	MA	NA										
	Corydon Ave., Median Lane	Asphali/Congrete	50450	N/A	NW	Clav	5.8	30.8	2.1	4.8	10.4	82.6	94	54	2

Notes:


Test Hole #1 Log for Corydon Avenue




Test Hole #2 Log for Corydon Avenue



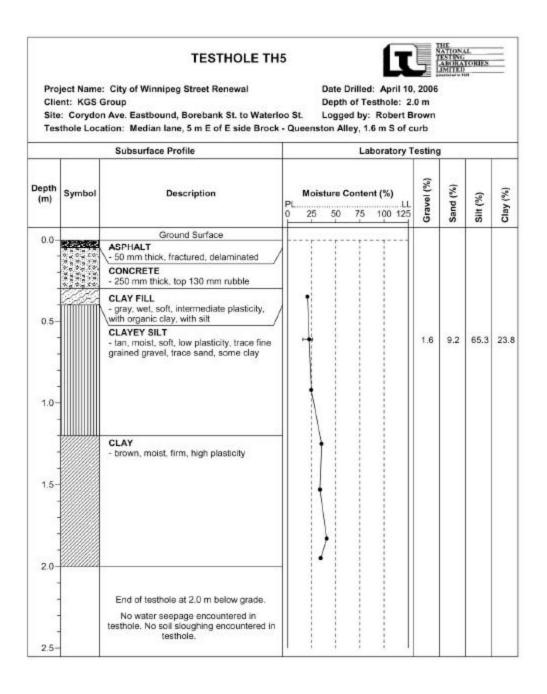
Test Hole #3 Log for Corydon Avenue



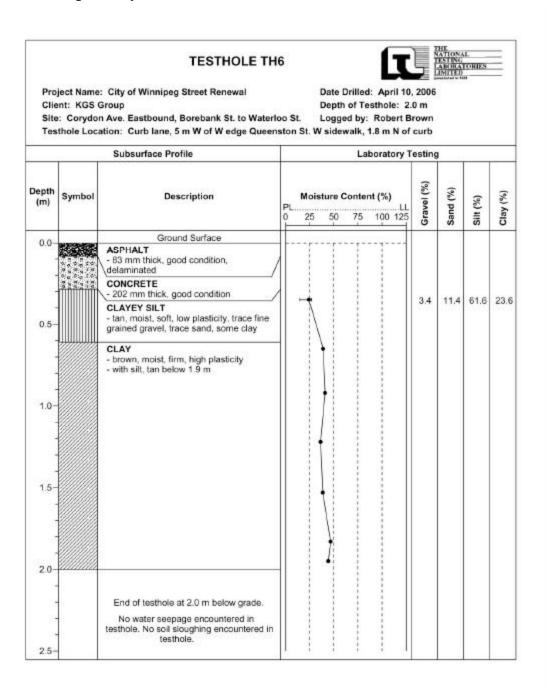
Test Hole #4 Log for Corydon Avenue




Test Hole #5 Log for Corydon Avenue



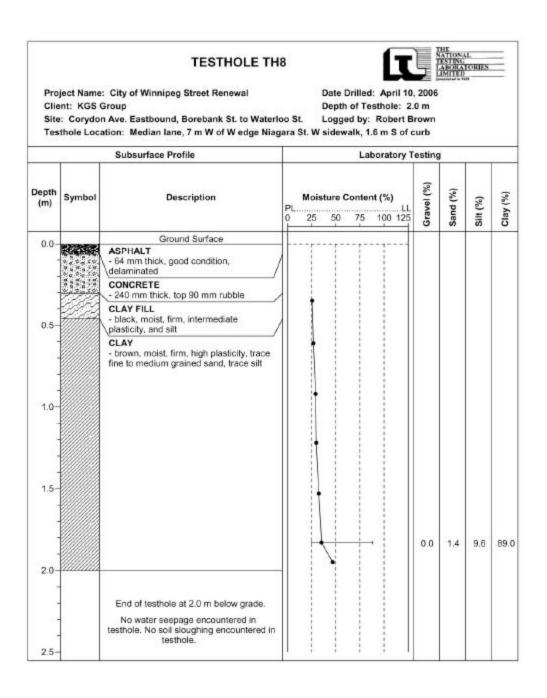
Test Hole #6 Log for Corydon Avenue




Test Hole #7 Log for Corydon Avenue




Test Hole #8 Log for Corydon Avenue



Test Hole #9 Log for Corydon Avenue




Test Hole #10 Log for Corydon Avenue




Pavement Core Photos 1-8

City of Winnipeg Street Renewal Program Corydon Avenue Eastbound Borebank Street to Waterloo Street







Pavement Core Photos 9-10

City of Winnipeg Street Renewal Program Corydon Avenue Eastbound Borebank Street to Waterloo Street



