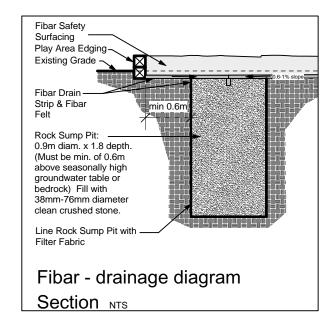
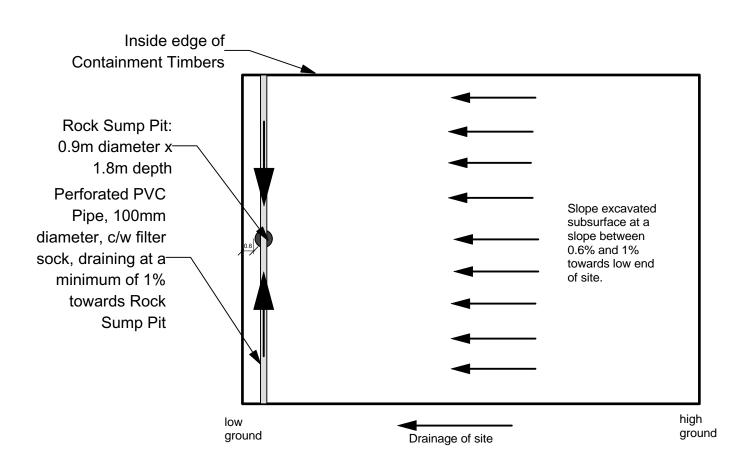


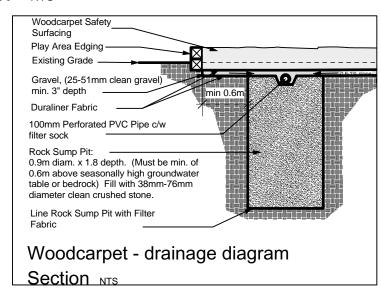
Fibar Drainage - drainage diagram Plan NTS





Woodcarpet - drainage diagram

Plan NTS



CONTRACTOR TO CONFIRM ALL DIMENSIONS AND REPORT ANY DISCREPANCIES TO CONTRACT ADMINISTRATOR PRIOR TO CONSTRUCTION. LOCATION OF UNDERGROUND STRUCTURES AS SHOWN ARE BASED ON THE BEST INFORMATION AVAILABLE BUT NO GUARANTEE IS GIVEN THAT ALL EXISTING UTILITIES ARE SHOWN OR THAT THE GIVEN LOCATIONS ARE EXACT. CONFIRMATION OF EXISTENCE AND EXACT LOCATION OF ALL SERVICES MUST BE OBTAINED FROM THE INDIVIDUAL UTILITIES BEFORE PROCEEDING WITH CONSTRUCTION.



THE CITY OF WINNIPEG Planning, Property and Development Department Planning and Land Use Division Unit 15 - 30 Fort Street, Winnipeg, MB, (R3C 4X5)

	DESIGNED BY	SP	CHECKED BY		
	DRAWN BY	SP	APPROVED BY	MANAGER, PARK AND OPEN SPACES	DATE
6)	HORIZ. SCALE VERT. SCALE	NTS			
,	DATE	January 2008		MANAGER, PLANNING AND LAND USE DIVISION	DATE

MACHRAY PARK
Play Area Safety Surfacing & Drainage

M.7-H5

DRAWING NO.

82-2007

E ADDRESS 475 Anderson Ave

BID OPPORTUNITY NO.