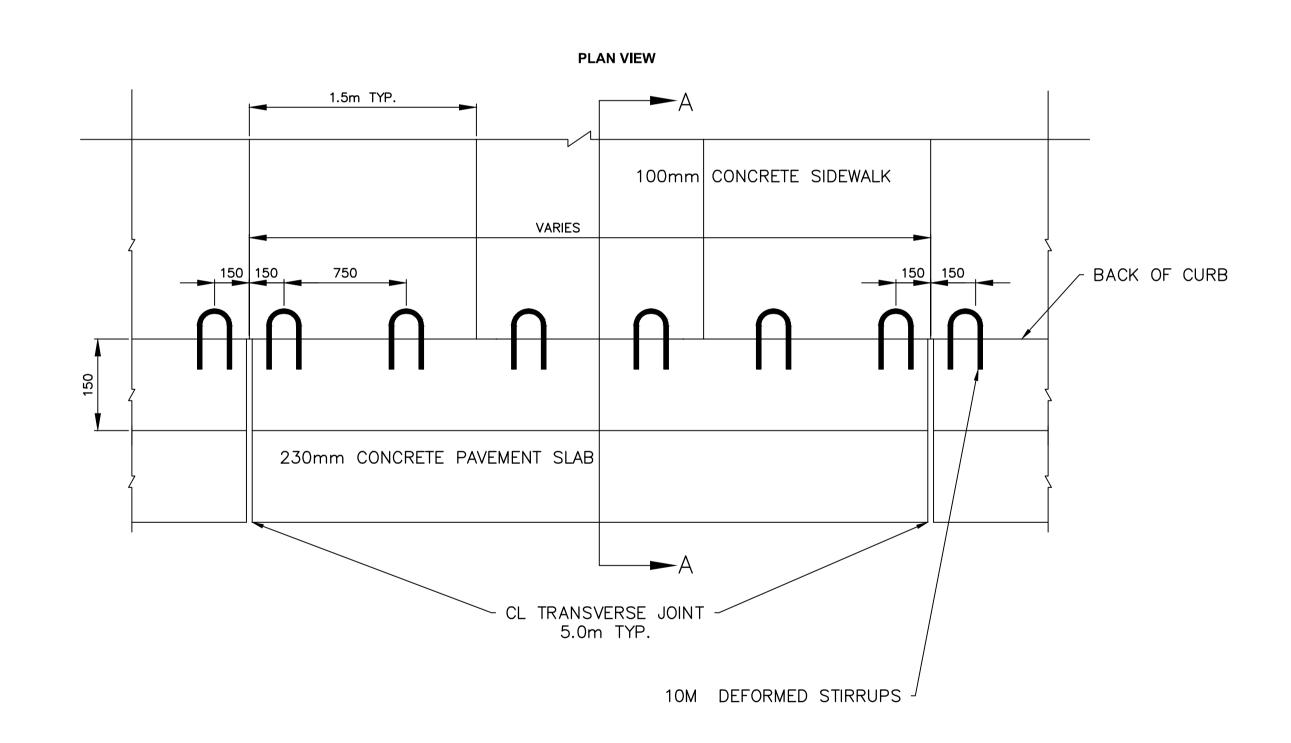
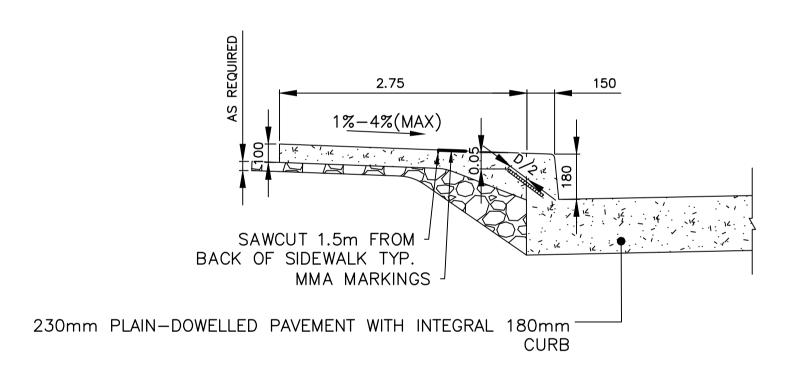


LOCAN AVENUE CONCRETE DECONSTRUCTION CROSS SECTIO

LOGAN AVENUE CONCRETE RECONSTRUCTION CROSS-SECTION (TYP) N.T.S.



SECTION A-A (TYP)



PRELIMINARY NOT TO BE USED FOR CONSTRUCTION

CONSTRUCTION NOTES

1) CURB REPLACEMENT AS DIRECTED BY THE CONTRACT ADMINISTRATOR.

2) ALL STREET RADIUS CURB UNDER 15M RADIUS SHALL BE REPLACED AS MODIFIED OR AS DIRECTED BY THE CONTRACT ADMINISTRATOR.

3) PAVEMENT REPAIRS SHOWN ARE ONLY A REPRESENTATIVE SAMPLE OF THE TENDERED QUANTITIES

4) ASPHALT TIE—INS ON APPROACHES TO BE DETERMINED IN THE FIELD BY THE CONTRACT ADMINISTRATOR.

6) INSTALL DETECTABLE WARNING SURFACE TILES AT CURB RAMPS AS PER CW 3326

5) ALL BULLNOSES TO HAVE SLOPED FACE.

WARNING

IF POWER EQUIPMENT OR EXPLOSIVES ARE TO BE USED FOR EXCAVATION ON THIS PROJECT THE CONTRACTOR MUST:

1)OBTAIN CLEARANCE FROM THE GAS UTILITY PRIOR TO EXCAVATION.
2)TAKE PRECAUTION TO AVOID DAMAGE TO GAS UTILITY INSTALLATIONS.

SEE PROVINCIAL REGULATION 210/72 FOR DETAILS


BID OPPORTUNITY NO. 12-2016

100mm CONCRETE SIDEWALK WITH THICKENED EDGE DETAIL (TYP) N.T.S.

METRIC
WHOLE NUMBERS INDICATE MILLIMETRES DECIMALIZED NUMBERS INDICATE METRES

~	HYDRANT	+		LDS/WWS			SIDEWALK BLOCKS	
8	VALVE	•		WATERMAIN	·		PAVING STONES	<u> </u>
ð	CURB STOP	•		GAS			ASPHALT OVERLAY	
	CONCRETE SIDEWALK	<u> </u>		TRAFFIC SIGNALS			FENCE	
0-0	0.L.S.	••		CONCRETE			SOD	
0	MANHOLE	•		CURB RENEWAL		EXISTING	LEGEND — PLAN	PROPOSED
	CATCH BASIN		231.000	ELEVATIONS	231.000		NORTH GUTTER	
Δ	CURB INLET	A		PROPERTY LINE			CENTER LINE	
Þ	HYDRO POLE		#	SURVEY BAR	+		SOUTH GUTTER	
\hookrightarrow	TRAFFIC SIGNAL POLE			GEODETIC BENCH MARK		_ · _ · _	NORTH SIDEWALK	— · — · —
	MMA MARKINGS			RAMP CURB			SOUTH SIDEWALK	
EXISTING	LEGEND — PLAN	PROPOSED	EXISTING	LEGEND — PLAN	PROPOSED	EXISTING	LEGEND — PROFILE	PROPOSED

LOCATION APPROVED UNDERGROUND STRUCTURES	B.M. ELEV.				ENGINEERING DIVISION			
SUPR. U/G STRUCTURES DATE COMMITTEE						ECHNOLOGY SEF 106 - 1155 PA		
NOTE: LOCATION OF UNDERGROUND STRUCTURES AS					DESIGNED BY	E.H. & M.D.	CHECKED BY	
SHOWN ARE BASED ON THE BEST INFORMATION AVAILABLE. BUT NO GUARANTEE IS GIVEN THAT ALL EXISTING UTILITIES ARE SHOWN OR					DRAWN BY	E.H. & M.D.	APPROVED BY	
THAT THE GIVEN LOCATIONS ARE EXACT. CONFIRMATION OF EXISTENCE AND EXACT	2	ISSUED FOR ENGINEERS APPROVAL	05/02/16	E.H.	HOR. SCALE			
LOCATION OF ALL SERVICES MUST BE OBTAINED FROM THE INDIVIDUAL UTILITIES	1	ISSUED FOR PLAN APPROVAL	04/11/16	E.H.	VERTICAL:	1:10		
BEFORE PROCEEDING WITH CONSTRUCTION.	NO.	REVISIONS	DATE	BY	DATE	<u>2016/05/02</u>		L





THE CITY OF WINNIPEG PUBLIC WORKS DEPARTMENT

Winnipèg	PUBLIC WORKS DEPARTMENT				
LOGAN AVENUE	LOGAN AVENUE	CITY DRAWING NUMBER P-3473-05			
	LOOAN AVENOE	SHEET 5 OF 6			

FROM **KEEWATIN STREET** TO **BLAKE STREET**CONCRETE RECONSTRUCTION AND ASSOCIATED WORKS

MISCELLANEOUS DETAILS

P-34/3-05						
SHEET	5	OF	6			
	Į	5				