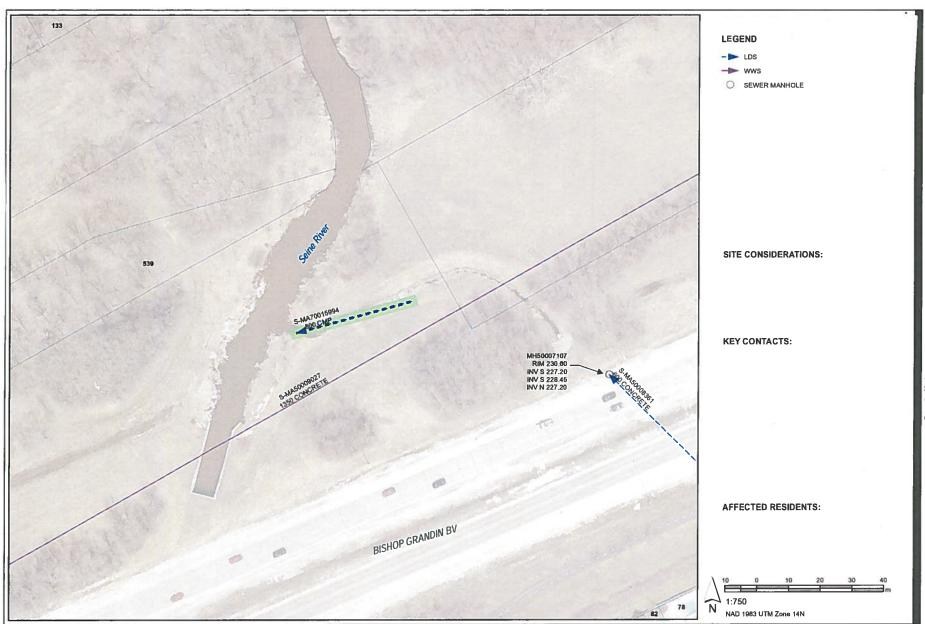
The City of Winnipeg RFP No. 802-2018 Template Version: SrC120180312 - Consulting Services RFP Appendix B Page 1 of 25

APPENDIX B – OUTFALL GENERAL LOCATION MAPS AND SITE SPECIFIC SUPPORTING DOCUMENTATION

BISHOP GRANDIN OUTFALL - (S-MA70015994)

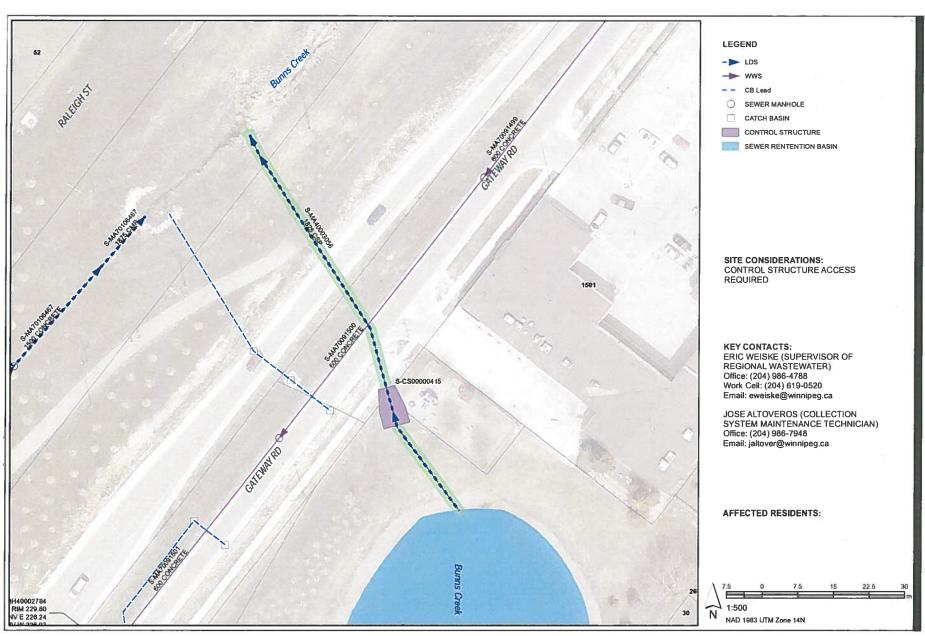
800 MILLIMETER DIAMETER LAND DRAINAGE SEWER OUTFALL LOCATED EAST OF ST. ANNES ROAD AT SEINE RIVER



Outfall Asset Number: S-MA70015994 - 37.71m Upstream Sewer Asset Number: None - 0m Upstream Manhole Coordinates: 637500.1700E, 5522632.3690N Location: 133 LAVALEE RD

GATEWAY ROAD OUTFALL – (S-MA40003056)

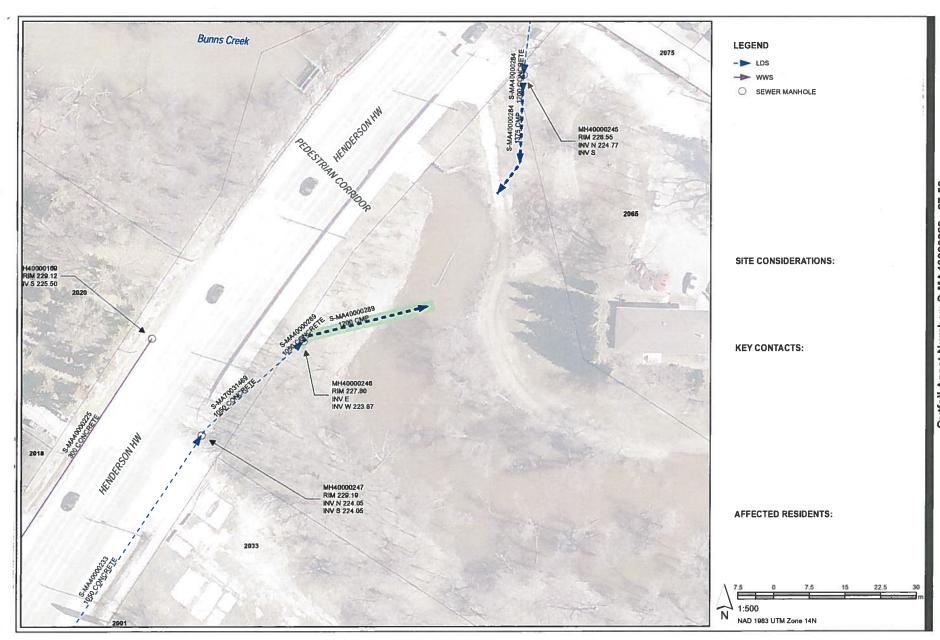
1825 MILLIMETER DIAMETER LAND DRAINAGE SEWER OUTFALL LOCATED ADJACENT TO 1501 GATEWAY ROAD AT BUNNS CREEK



Outfall Asset Number: S-MA40003056 - 91.64m Upstream Sewer Asset Number: None - 0m Upstream Manhole Coordinates: 639470.8086E, 5533786.6093N Location: 642 GILMORE AV

HENDERSON HIGHWAY OUTFALL - (S-MA40000289)

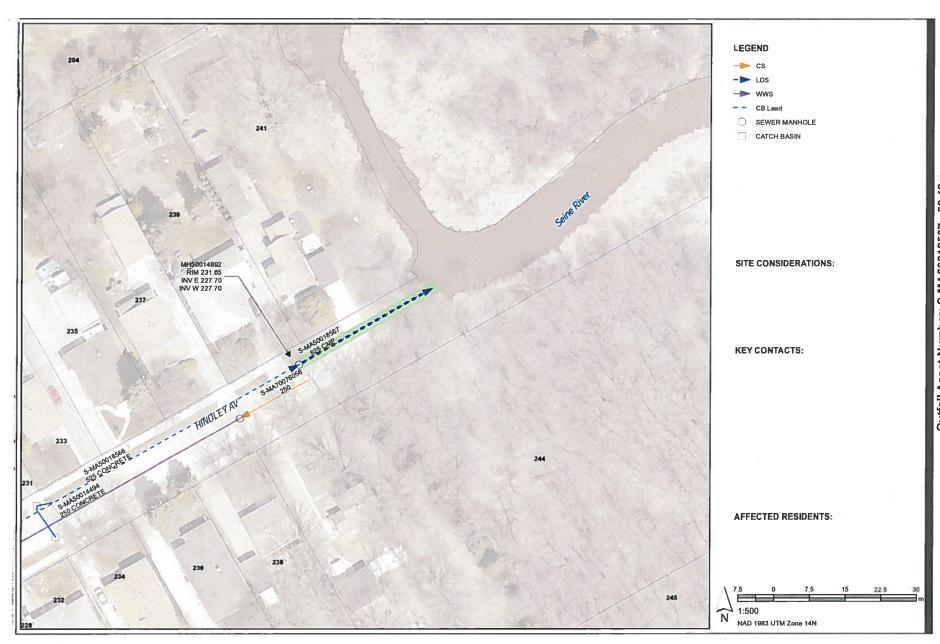
1200 MILLIMETER DIAMETER LAND DRAINAGE SEWER OUTFALL LOCATED ADJACENT TO 2033 HENDERSON HIGHWAY AT BUNNS CREEK



Outfall Asset Number: S-MA40000289 - 27.52m Upstream Sewer Asset Number: None - 0m Upstream Manhole Coordinates: 638412.6167E, 5535794.7272N Location: 2065 HENDERSON HWY

HINDLEY AVENUE OUTFALL - (S-MA50018567)

525 MILLIMETER DIAMETER LAND DRAINAGE SEWER OUTFALL LOCATED AT THE EAST END OF HINDLEY AVENUE AT SEINE RIVER



Outfall Asset Number: S-MA50018567 - 32.42m Upstream Sewer Asset Number: None - 0m Upstream Manhole Coordinates: 637182.0943E, 5523237.7602N Location: 241 HINDLEY AVE

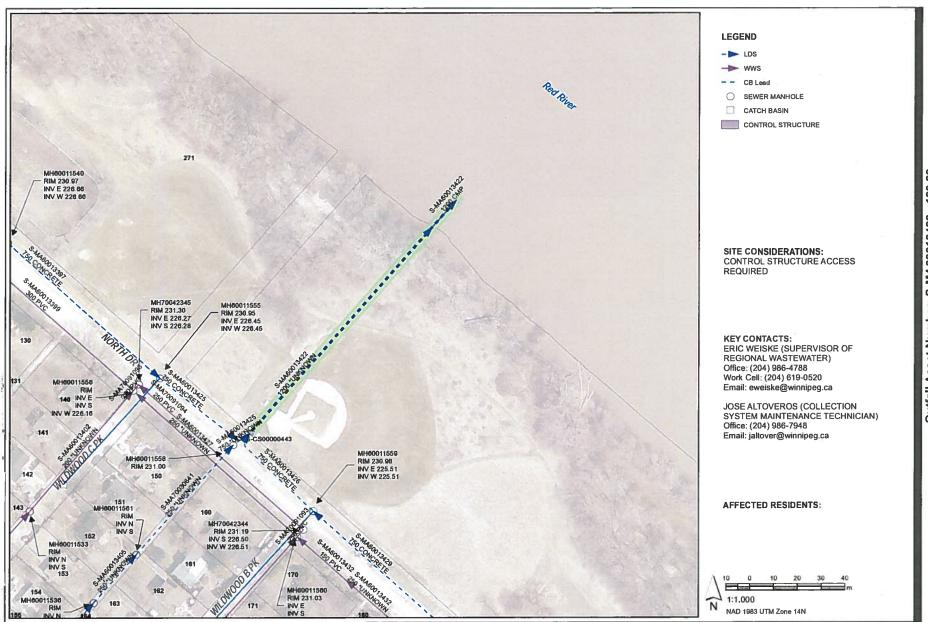
JAE EADIE PARK OUTFALL - (S-MA20008967)

2340 MILLIMETER DIAMETER COMBINED SEWER OUTFALL LOCATED BEHIND 146 RIVERBEND CRESCENT AT ASSINIBOINE RIVER

Outfall Asset Number: S-MA20008967 - 41.26m Upstream Sewer Asset Number: None - 0m Upstream Manhole Coordinates: 628711.4598E, 5526506.0328N Location: 125 PARKSIDE DR

NORTH DRIVE OUTFALL - (S-MA60013422)

1200 MILLIMETER DIAMETER LAND DRAINAGE SEWER OUTFALL LOCATED NORTH OF WILDWOOD PARK B AT RED RIVER

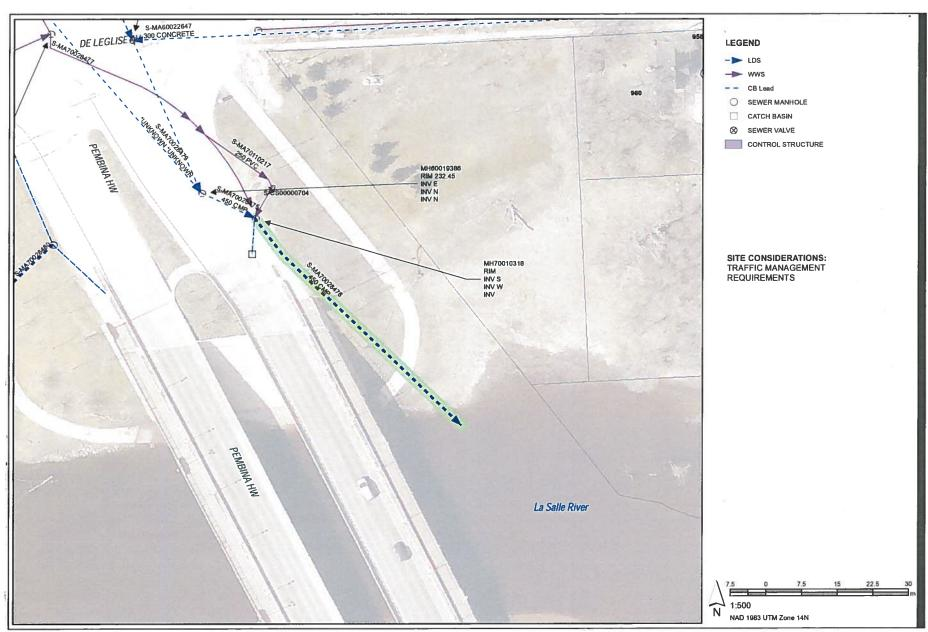


Outfall Asset Number: S-MA60013422 - 129.89m Upstream Sewer Asset Number: None - 0m Upstream Manhole Coordinates: 634691.8165E, 5523409.6953N Location: WILDWOOD B PK & NORTH DR



PEMBINA HIGHWAY OUTFALL - (S-MA70028476)

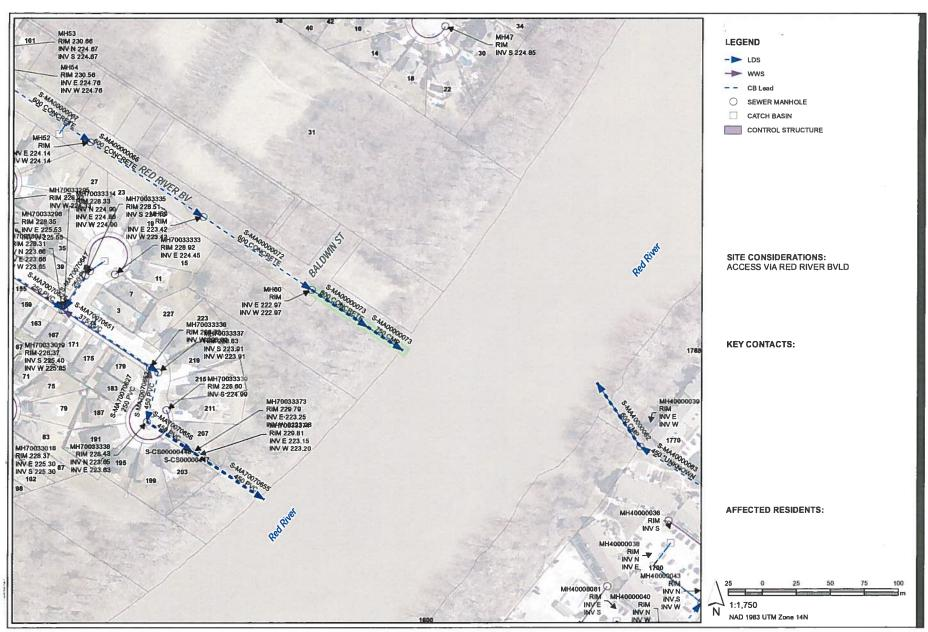
450 MILLIMETER DIAMETER LAND DRAINAGE SEWER OUTFALL LOCATED SOUTH OF DE L'EGLISE AVENUE AT LA SALLE RIVER



Outfall Asset Number: S-MA70028476 - 61.8m Upstream Sewer Asset Number: None - 0m Upstream Manhole Coordinates: 633045.4465E, 5514061.8585N Location: 3564 PEMBINA HWY

RED RIVER BOULEVARD OUTFALL - (S-MA00000073)

750 MILLIMETER DIAMETER LAND DRAINAGE SEWER OUTFALL LOCATED AT THE EAST END OF RED RIVER BOULEVARD AT RED RIVER

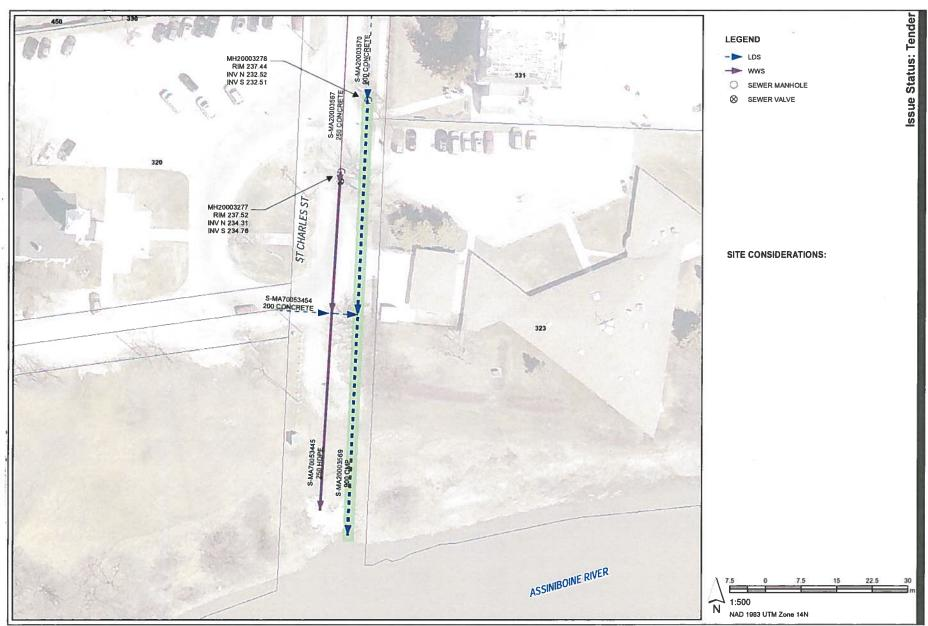


Outfall Asset Number: S-MA00000073 - 81m Upstream Sewer Asset Number: None - 0m Upstream Manhole Coordinates: 637529.7948E, 5535310.7804N Location: 219 MCBETH GROVE



ST. CHARLES STREET OUTFALL - (S-MA20003569)

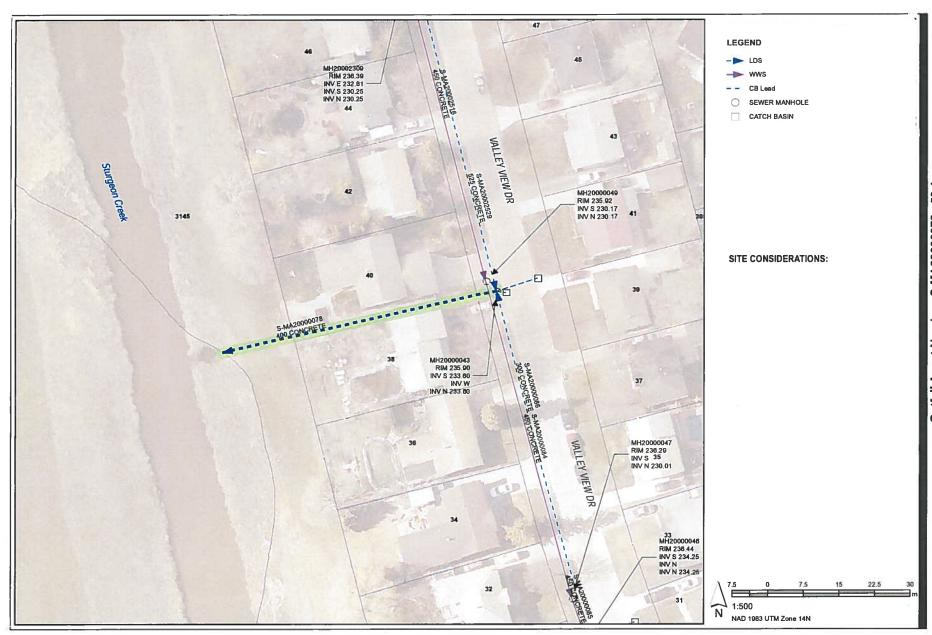
900 MILLIMETER DIAMETER LAND DRAINAGE SEWER OUTFALL LOCATED AT THE SOUTH END OF ST. CHARLES STREET AT ASSINIBOINE RIVER



Outfall Asset Number: S-MA20003569 - 92.03m Upstream Sewer Asset Number: None - 0m Upstream Manhole Coordinates: 620657.3030E, 5525948.6722N Location: 330 ST CHARLES

VALLEY VIEW DRIVE OUTFALL - (S-MA20000078)

400 MILLIMETER DIAMETER LAND DRAINAGE SEWER OUTFALL LOCATED BETWEEN 40 AND 38 VALLEY VIEW DRIVE AT STURGEON CREEK (ABANDONMENT)



Outfall Asset Number: S-MA20000078 - 59.1m Upstraam Sewer Asset Number: None - 0m Upstraam Manhole Coordinates: 623041.0928E, 5527969.0077N Location: 38 VALLEY VIEW DR

VALLEY VIEW DRIVE NEW OUTFALL

REROUTE THE LAND DRAINAGE SEWER ON VALLEY VIEW DRIVE AND CONSTRUCT A NEW OUTFALL LOCATED BETWEEN 46 AND 48 VALLEY VIEW DRIVE AT STURGEON CREEK

PROPOSED CONSTRUCTION DRAWING OF THE CURRENT LAND DRAINAGE SYSTEM ON VALLEY VIEW DRIVE

