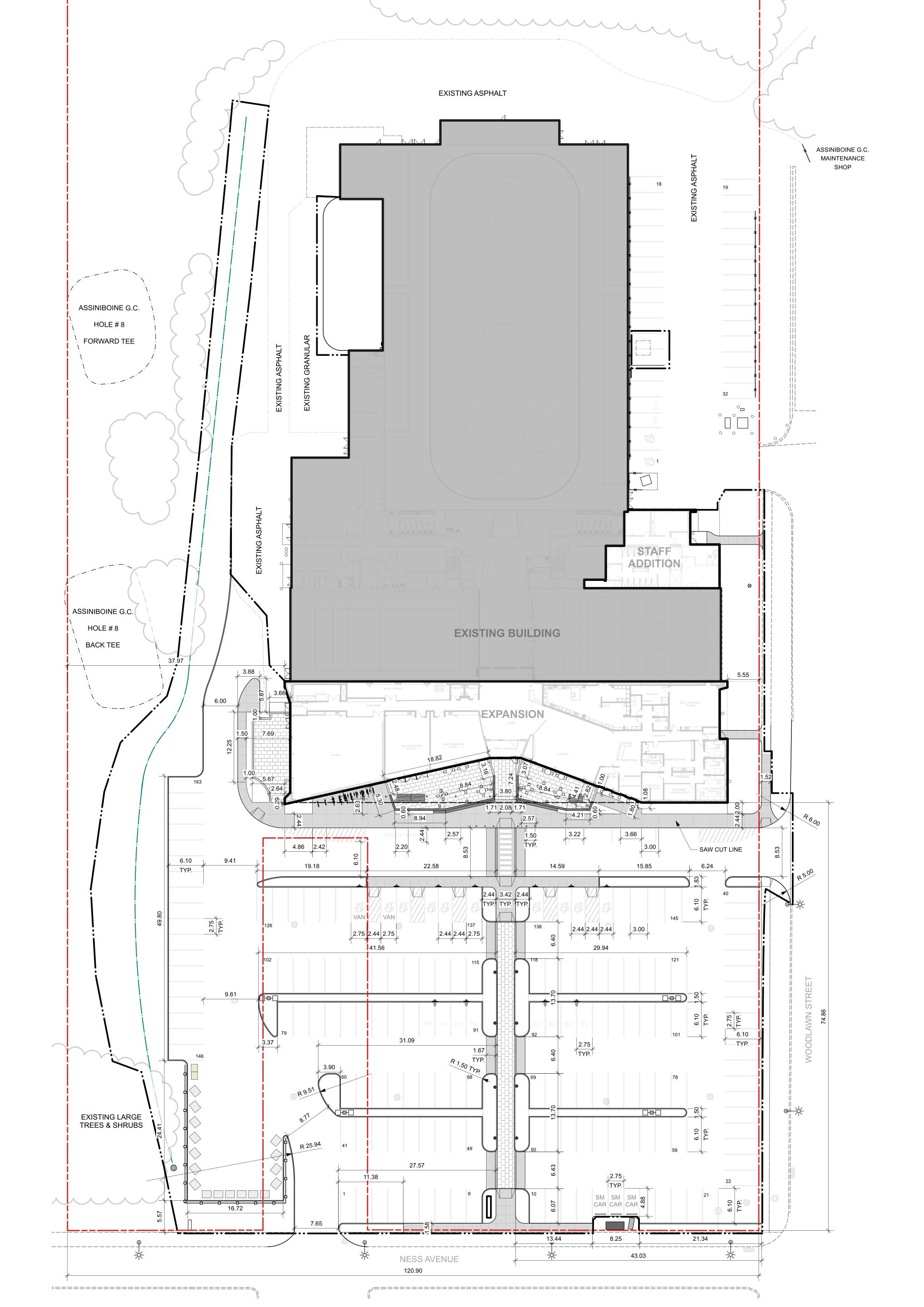
The City of Winnipeg Appendix A RFP No. 189-2023A Page 1 of 3

APPENDIX A:

PROPOSED RENOVATION DRAWINGS



GENERAL NOTES:

THIS DRAWING MUST NOT BE SCALED.

THE GENERAL CONTRACTOR SHALL VERIFY ALL DIMENSIONS, DATUMS AND LEVELS PRIOR TO COMMENCEMENT OF WORK. ALL ERRORS AND OMISSIONS TO BE REPORTED IMMEDIATELY TO THE

LANDSCAPE CONSULTANT. VARIATIONS & MODIFICATIONS TO WORK SHOWN ON THESE DRAWINGS SHALL NOT BE CARRIED OUT WITHOUT WRITTEN PERMISSION FROM THE LANDSCAPE

THIS DRAWING IS THE EXCLUSIVE PROPERTY OF THE LANDSCAPE CONSULTANTS AND CAN BE REPRODUCED ONLY WITH THE PERMISSION OF THE LANDSCAPE CONSULTANTS, IN WHICH CASE THE REPRODUCTION MUST BEAR THEIR NAME AS LANDSCAPE CONSULTANTS.

LAYOUT NOTES:

CONSULTANT.

1. ALL DIMENSIONS ARE IN METERS UNLESS OTHERWISE SPECIFIED.

2. ENSURE THE LOCATION OF ALL EXISTING SERVICES BOTH OLD AND RECENTLY INSTALLED ARE CLEARLY LOCATED ON SITE PRIOR TO CONSTRUCTION.

3. THE CONTRACTOR WILL BE RESPONSIBLE FOR REPAIRING ALL DAMAGE CAUSED TO SERVICES DURING CONSTRUCTION. 4. LAYOUT PLANS WILL BE AVAILABLE IN DWG & DXF FORMAT FOR GPS LAYOUT. CONTRACTOR MUST USE GPS LAYOUT, DIMENSIONS ON DRAWINGS ARE SHOWN FOR VERIFICATION ONLY. REPORT ANY ON SITE DISCREPANCIES TO THE LANDSCAPE CONSULTANT IMMEDIATELY.

5. STAKE OUT DESIGN AND CONFIRM LAYOUT WITH LANDSCAPE CONSULTANT ON SITE PRIOR TO ROUGH

6. REPORT ANY ONSITE DISCREPANCIES TO THE LANDSCAPE CONSULTANT IMMEDIATELY.

LEGEND PROPERTY LINE LIMITS OF WORK ————— NEW FENCE BARRIER CURB - REFER TO CIVIL C.I.P. CONC. WALL W/ FLOATING INTEGRATED WOOD C.I.P. CONC. HEADER NEW C.I.P. CONC. SIDEWALK NEW PRECAST CONCRETE UNIT PAVERS **NEW BIKE RACK** NEW PICNIC TABLE NEW TABLE C/W CHAIRS NEW PLANTER WITH ANNUALS PARKING SIGNAGE EXISTING STREET LIGHT STANDARD PARKING LOT LIGHT STANDARD - REFER TO ELECTRICAL PEDESTRIAN LIGHT BOLLARD - REFER TO ELECTRICAL BUILDING LIGHT FIXTURE - REFER TO ELECTRICAL ELECTRICAL OUTLET - REFER TO ELECTRICAL EXISTING TREE CANOPY TO REMAIN EXISTING CATCH BASIN - REFER TO CIVIL EXISTING MAN HOLE - REFER TO CIVIL NEW CATCH BASIN - REFER TO CIVIL

Drawn By: OD Printing Date: 2023-04-17 PRELIMINARY NOT FOR CONSTRUCTION

Drawings and specifications, as instruments of service are the property of the architects, the copyright in the same being reserved to them. No reproduction may be made without the permission of the architects, and when made, must bear their names. All prints to be The contractor is to verify dimensions and data noted herein with conditions on the site and is held responsible for reporting any discrepancy to the architects for adjustment.

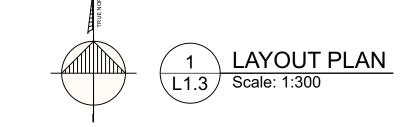


Winnipeg Manitoba Canada R3B 0P4 t: (204) 942.0681 f: (204) 943.8676

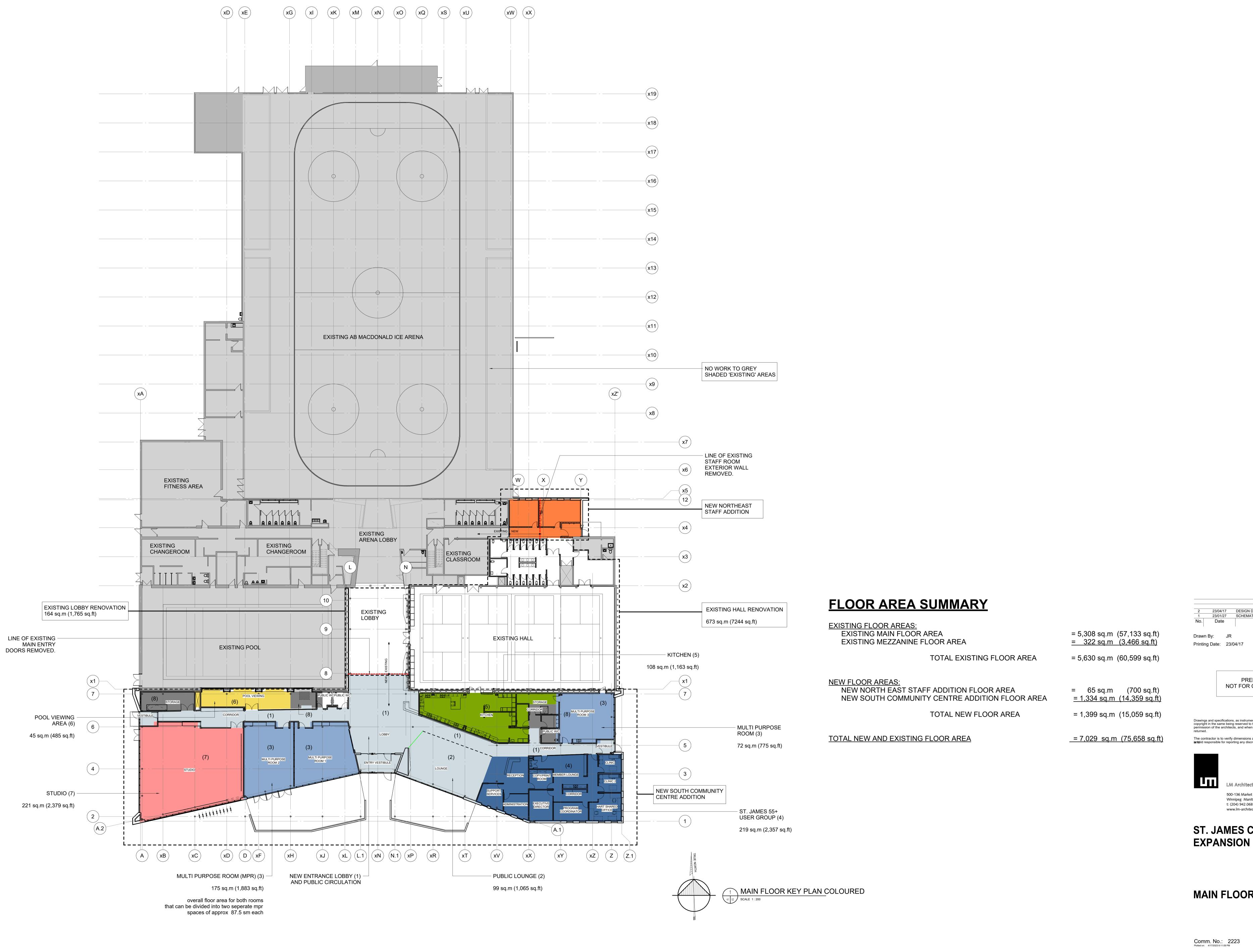


ST. JAMES CIVIC CENTRE EXPANSION

LAYOUT PLAN



Comm. No.: 2223 Sheet: L1.3



23/04/17 23/01/27 Date DESIGN DEVELOPMENT REVIEW SCHEMATIC DESIGN REVIEW

> **PRELIMINARY** NOT FOR CONSTRUCTION

Drawings and specifications, as instruments of service are the property of the architects, the copyright in the same being reserved to them. No reproduction may be made without the permission of the architects, and when made, must bear their names. All prints to be returned. The contractor is to verify dimensions and data noted herein with conditions on the site is rightly responsible for reporting any discrepancy to the architects for adjustment.

LM Architectural Group

t: (204) 942.0681 f: (204) 943.8676 www.lm-architects.com ST. JAMES CIVIC CENTER -

Winnipeg Manitoba Canada R3B 0P4

MAIN FLOOR KEY PLAN

Comm. No.: 2223
Plotted on: 4/17/2023 6:11:09 PM