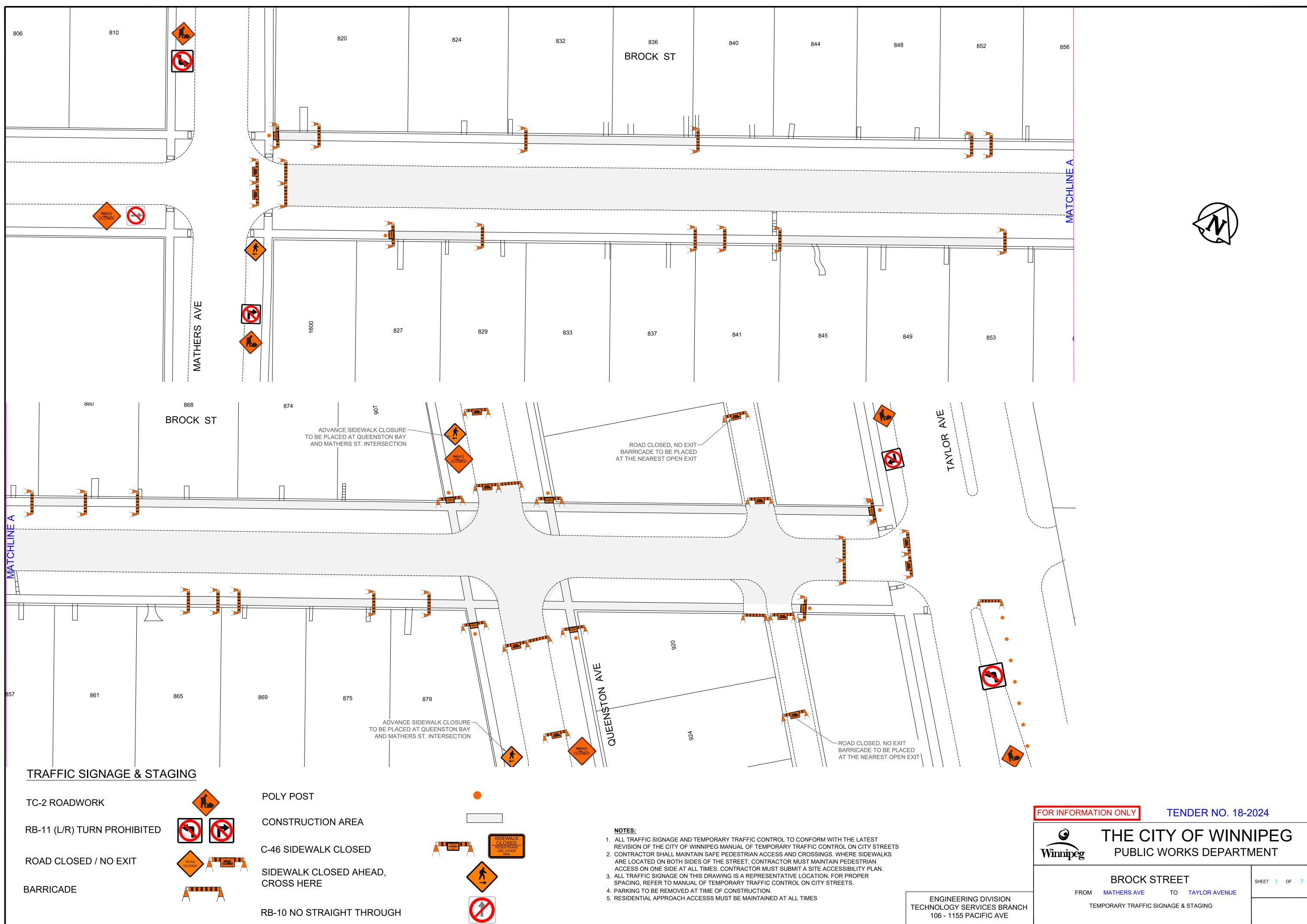
Specification Page 1 of 1

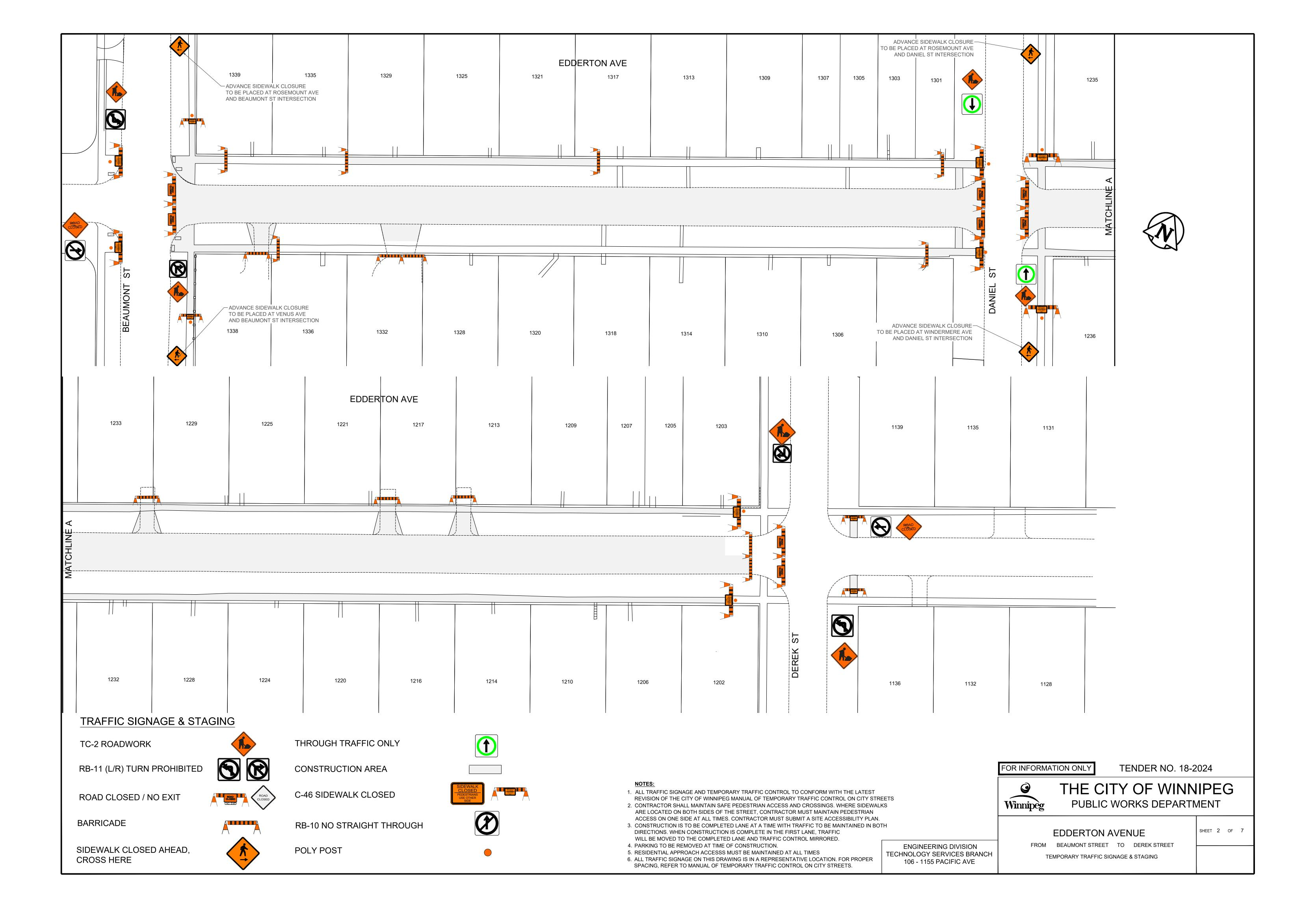
APPENDIX 'D' – TEMPORARY TRAFFIC CONTROL SIGNAGE DRAWINGS

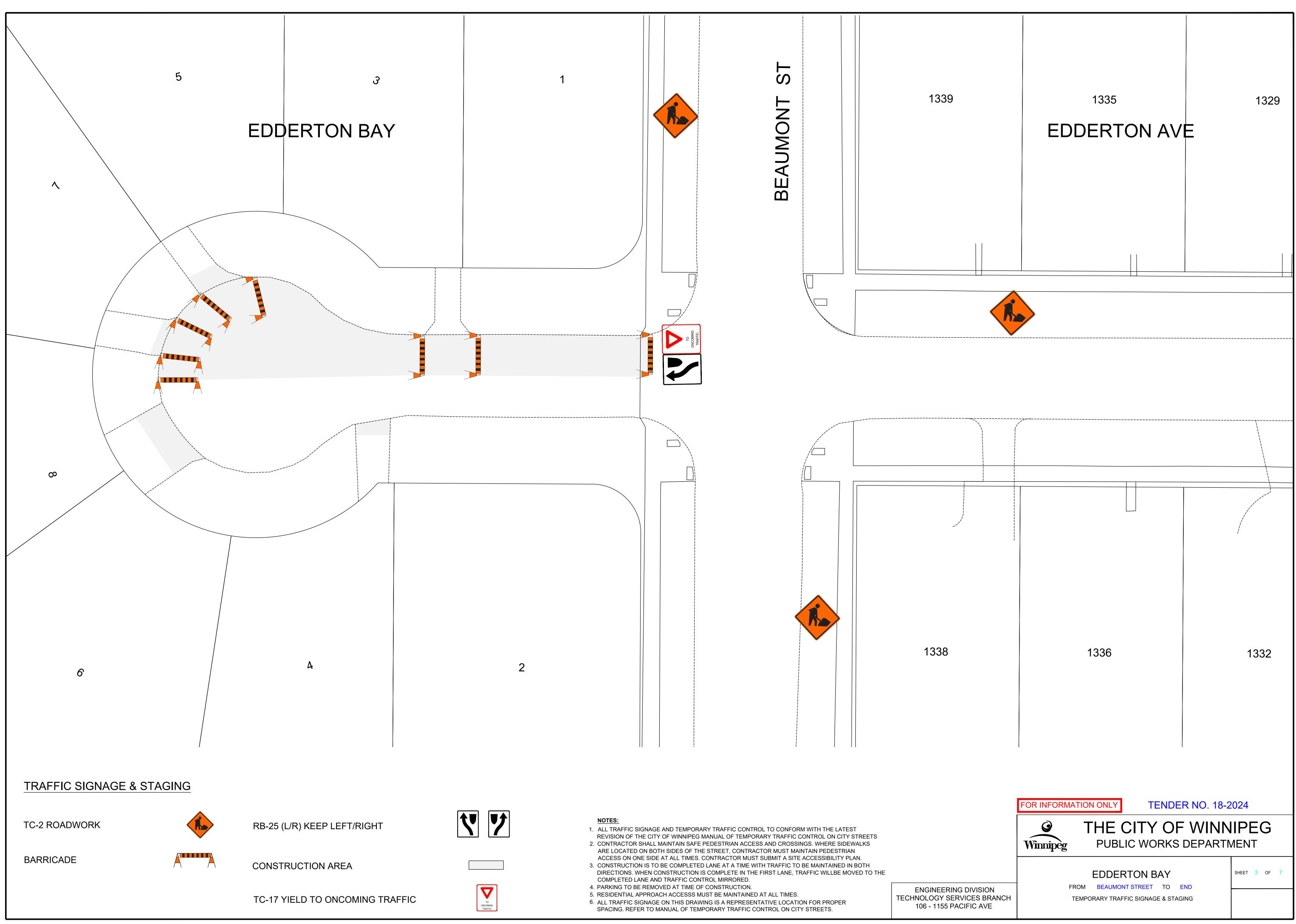
TEMPORARY TRAFFIC CONTROL SIGNAGE DRAWINGS FOR:

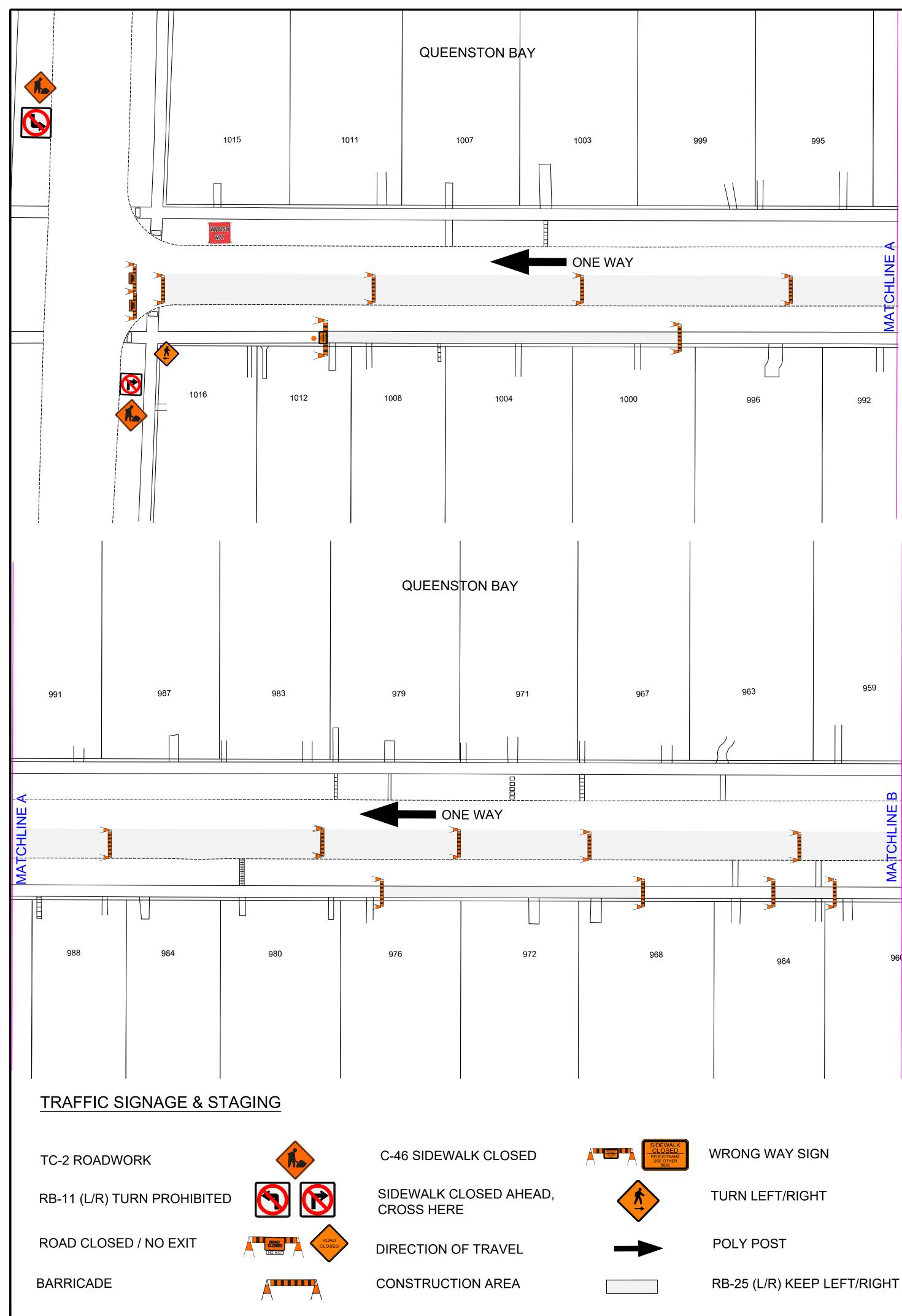
Brock Street from Mathers Avenue to Taylor Avenue – Asphalt Pavement Reconstruction Edderton Avenue from Beaumont Street to Derek Street – Asphalt Pavement Reconstruction Edderton Bay from Beaumont Street to End – Asphalt Pavement Resurface Queenston Bay – West Leg from Mathers Avenue to Brock Street – Concrete Pavement Rehabilitation Rosemount Avenue from Beaumont Street to Derek Street – Asphalt Pavement Reconstruction Rosemount Avenue from Derek Street to Wynne Street – Asphalt Pavement Resurface

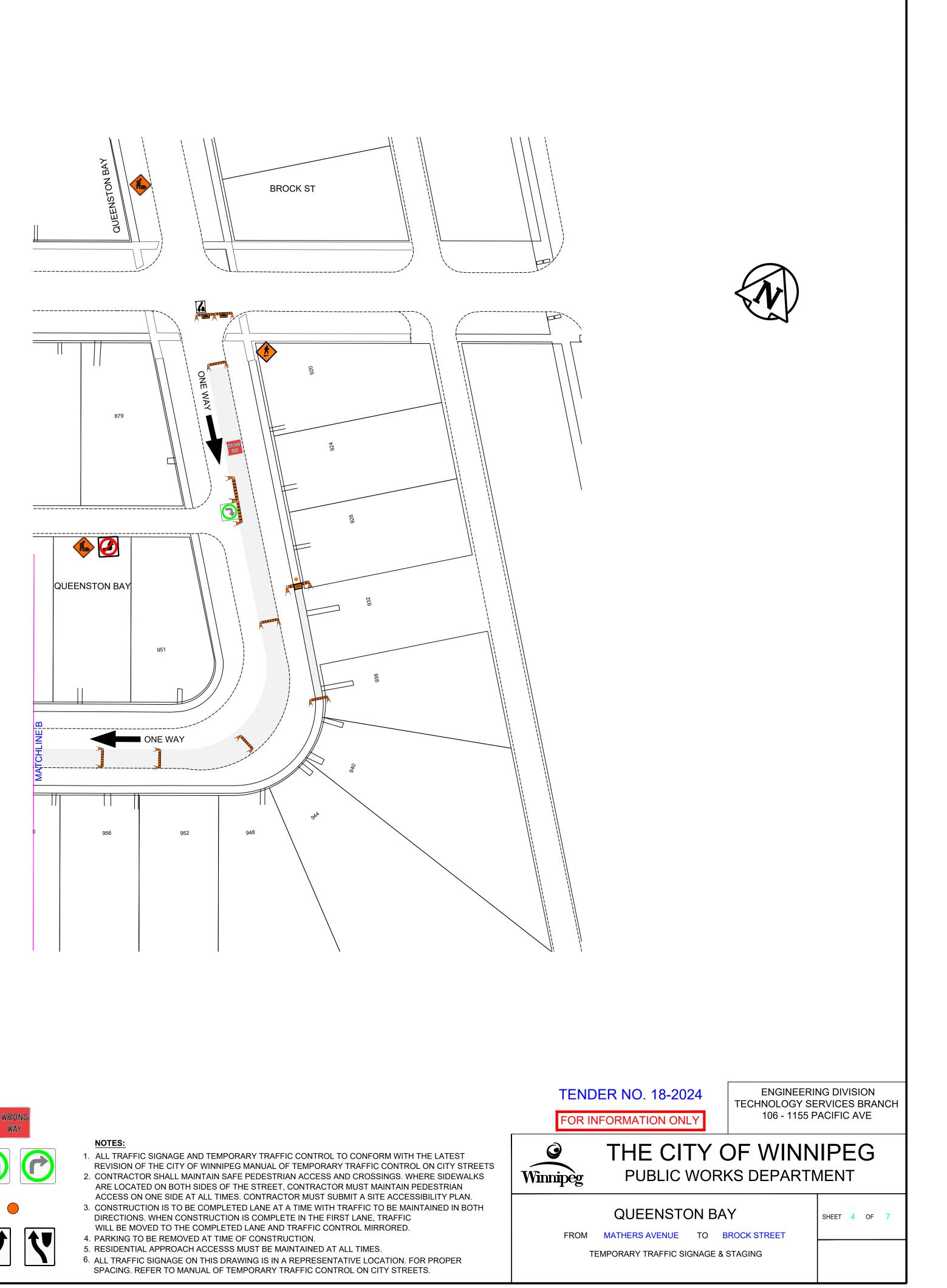
Rosemount Bay from Beaumont Street to End – Asphalt Pavement Resurface

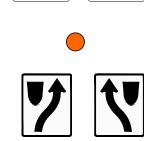












WAY

