

Yellow Ribbon Greenway

Extension to St. Matthews

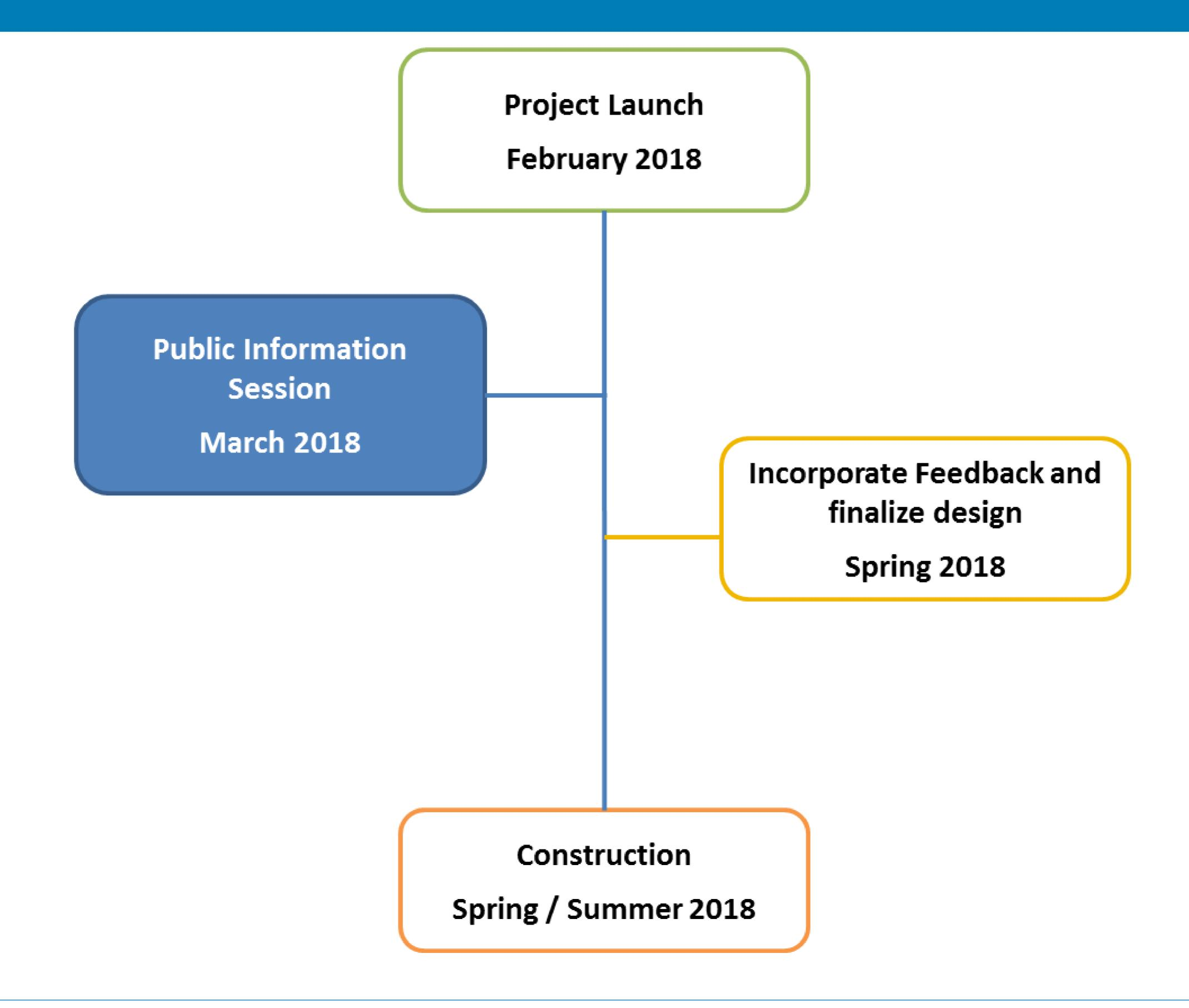
Avenue

Information Session
Bord-Aire Community Centre
471 Hampton St.
March 6, 2018

winnipeg.ca/WalkBikeProjects

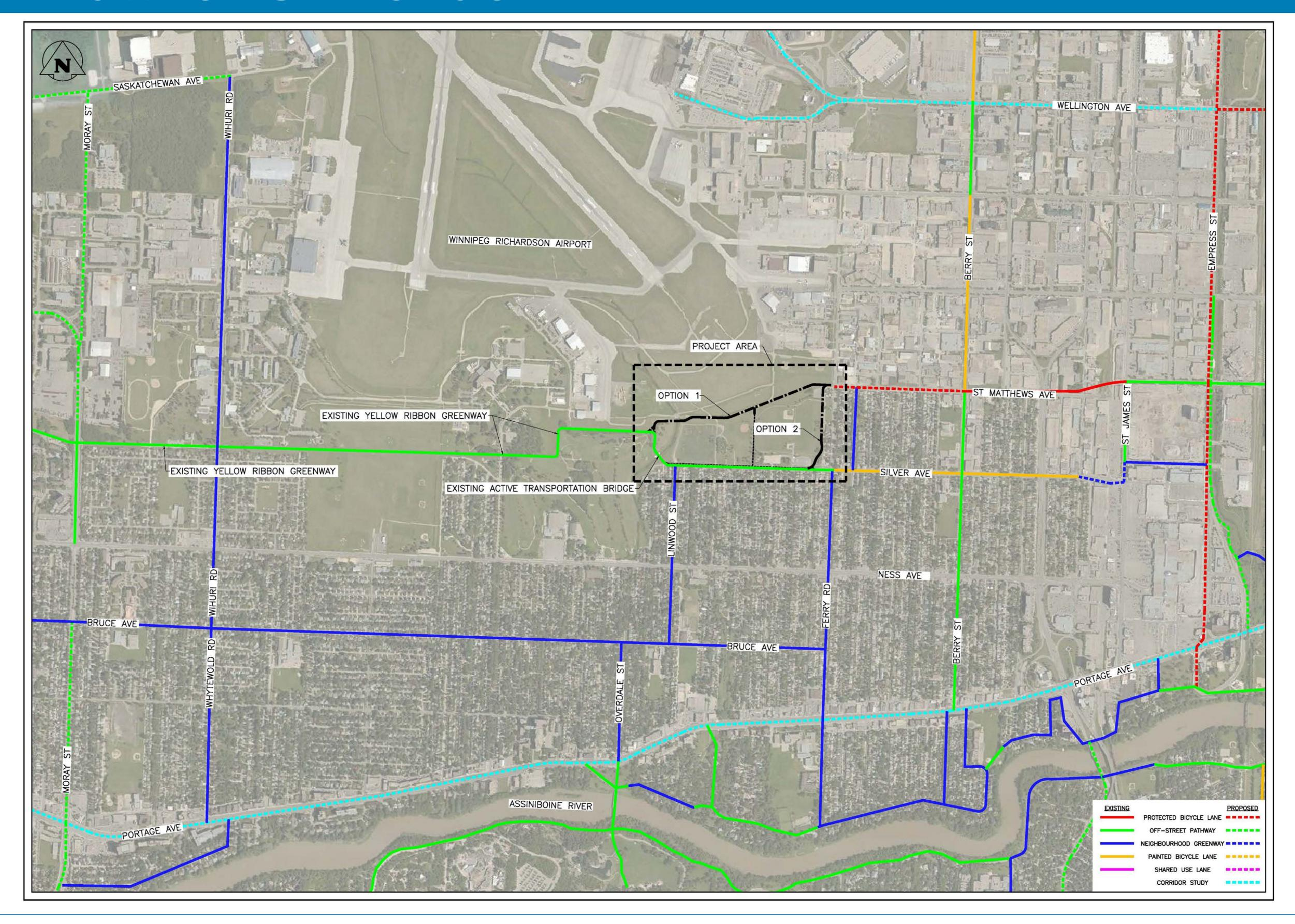


Timeline





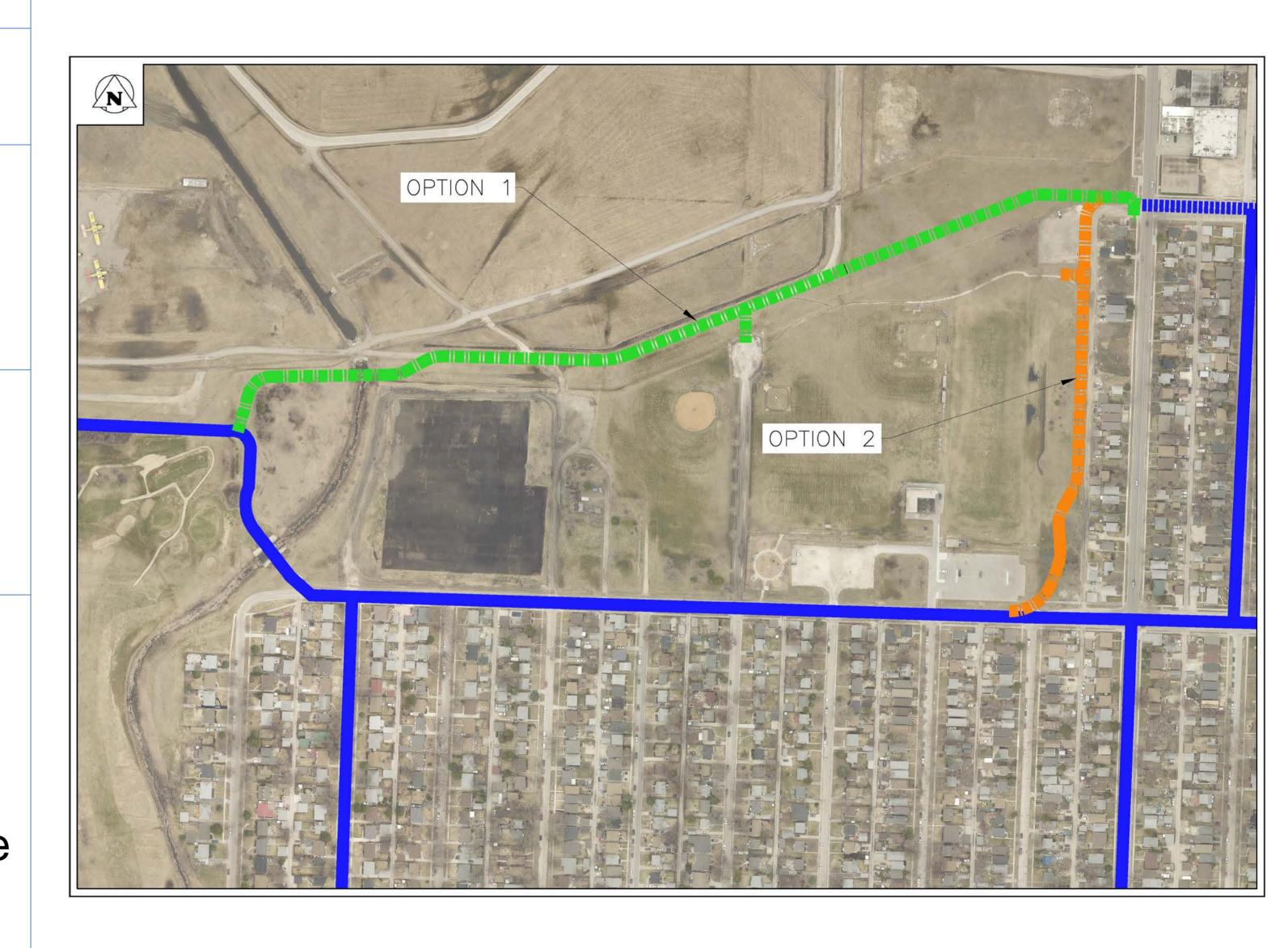
Extension from Yellow Ribbon Greenway to St. Matthews Avenue





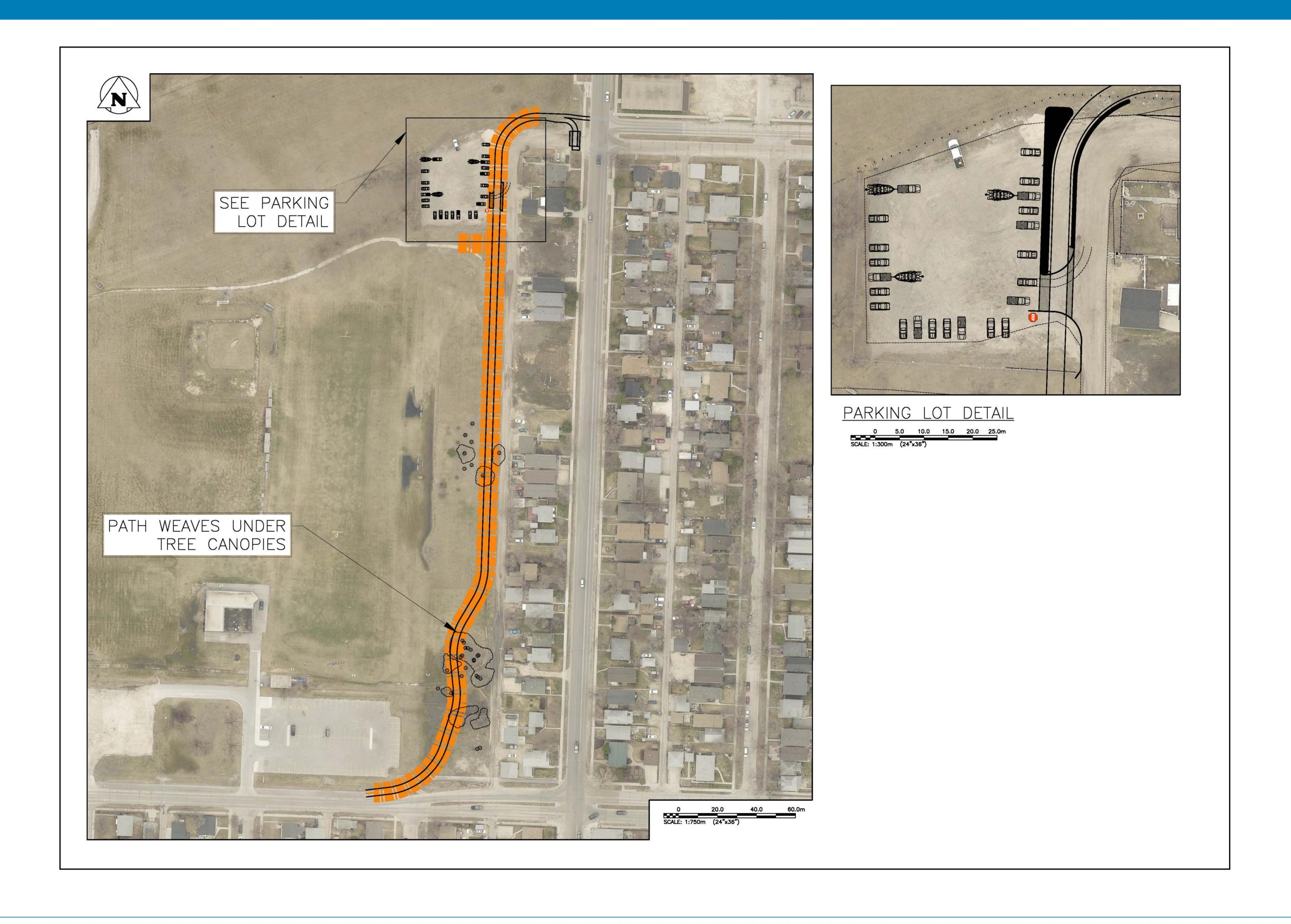
Option Evaluation

Option 1	Option 2
Takes roughly 150 seconds to complete	Takes roughly 210 seconds to complete
The estimated cost to build is \$1,300,000	The estimated cost to build is \$650,000
This is a continuation of an off- street path	Uses an already existing multi-use path on Silver Avenue and a new off-street path parallel to the back alley on Ferry Road
Requires additional funding and may not be completed for two-three years	Can be completed within the existing capital budget allocation and can be constructed in the summer of 2018
Matthews Avenue as a long-term goal. The proposed road alignment	There are currently no planned roadworks that would interfere with Option 2 in the future. The Option 2 alignment can be maintained to provide improved connectivity to the community south of Silver Avenue.



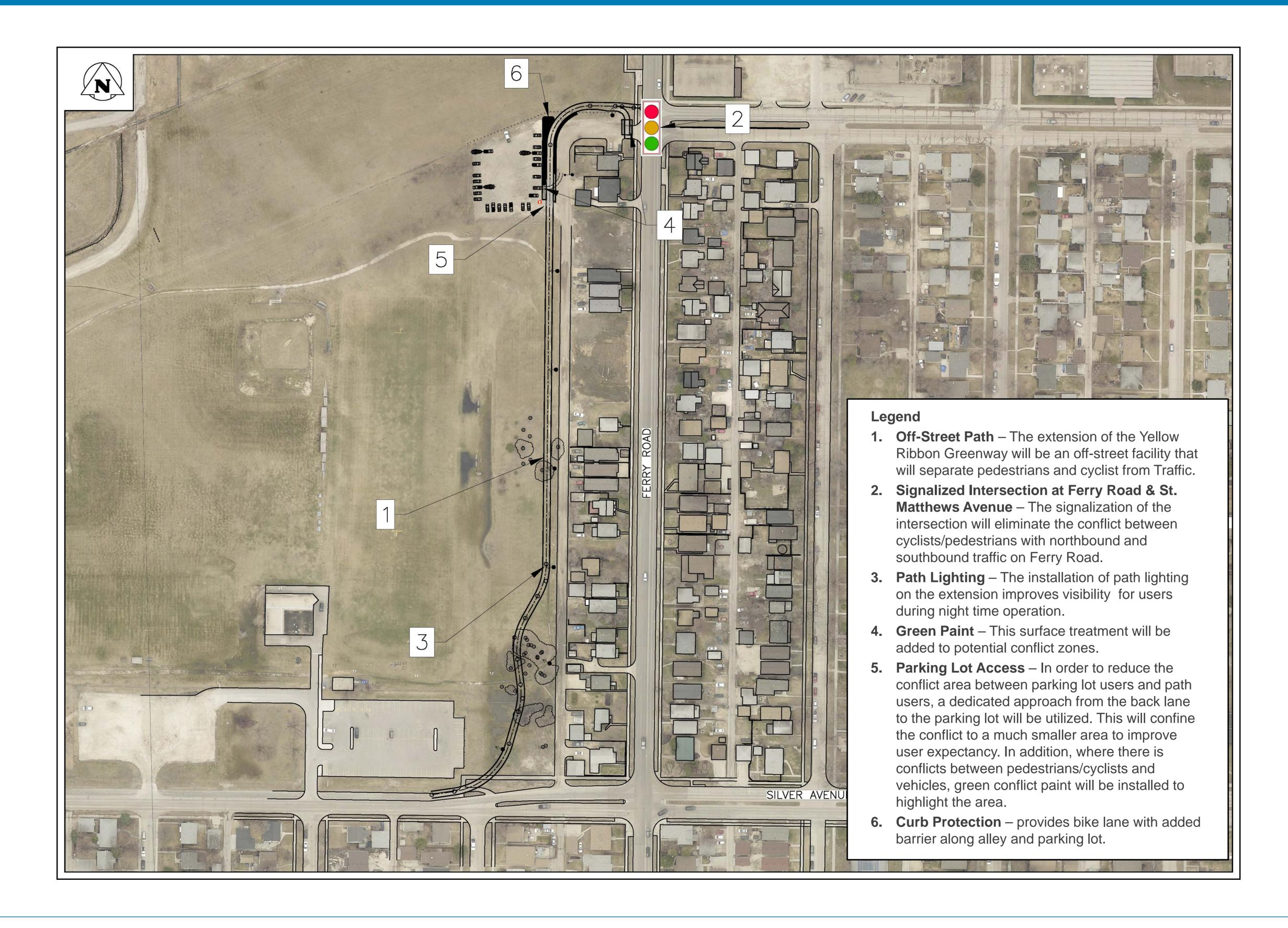


Preferred Option





Safety Features



Read more about this and other City of Winnipeg pedestrian and cycling projects online: winnipeg.ca/WalkBikeProjects

For more information contact:

Stephanie Whitehouse, Active Transportation Coordinator, Public Works Division 204-986-4966 or email Swhitehouse@winnipeg.ca

Before you go, please take a moment to complete an exit survey and hand it in at the registration table. We appreciate your participation and value your comments.

Thank you for coming today!